


Software Modernization and Appraisal Services for Jackson County, Missouri

Tyler Technologies, Appraisal & Tax Solutions





Troy Fryman

Heartland Regional Sales Lead

Curtis Tyler

Appraisal Project Supervisor

Mark Folkerts

Vice President of Appraisal Operations



Solutions working together to simplify complex operations











Productivity Tools Data & Insights



Cybersecurity

Tyler-Wide







The country's only national mass appraisal services company with more than 80 years of industry experience and expertise









The industry's most comprehensive solution for property appraisal and tax administration





Additional Tyler Solutions in Jackson County



INCODE COURT



INCODE ERP



Additional Tyler Solutions in Kansas City, MO







INCODE ERP



TYLER PULSE



TYLER NETWORK SERVICES



BRAZOS



ENERGOV



MOBILE EYES













NEW WORLD

TYLER EAM S

SOCRATA

MYCIVIC

TYLER GIS

VERSATRANS



Additional Tyler Solutions in Kansas City, MO

Solutions in Many Departments

- City Administration
- Schools
- Police Department
- Fire Department
- Board of Police Commissioners



Proposed Services



Jackson County Assessment Department

- Computer-Assisted Mass Appraisal (CAMA) System
- Maintenance of Assessment Records & Reassessment Services



Proposed Services



Jackson County Assessment Department

- Goals of the Appraisal Services projects:
 - Fair and equitable valuation across the County.
 - Staff training, knowledge and resource transfer to the County.
 - Appraisal characteristic data collection verification for all property types.
 - Enhanced processes and procedures to maintain forward valuations.
 - Public relations and transparency through all stages of the project and beyond
 - Leverage full technology use in the daily operations and maintenance of the assessment roll.







Improve outcomes and gain actionable insights into your assessment data



Jackson County Dashboard

Feb 18, 2017 - Feb 18, 2020 🗸

Overview


Analysis

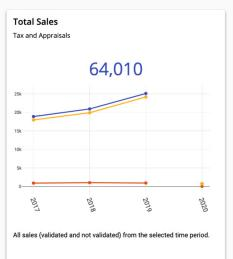


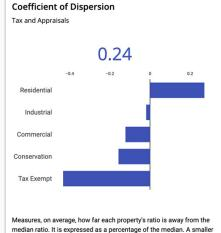


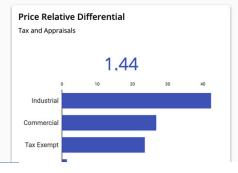
Total appraised value across all property classes for the current tax year parcel file.

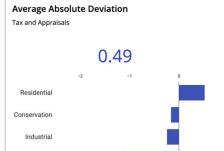
All Metrics Bookmarks Sales Appeals New Construction Exemptions Commercial Network

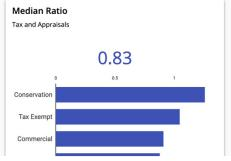


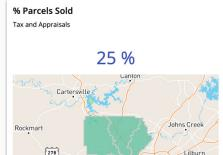












COD indicates more uniform assessment.







