IN THE COUNTY LEGISLATURE OF JACKSON COUNTY, MISSOURI

AN ORDINANCE appropriating \$7,809.00 from the undesignated fund balance of the 2018 Park Fund in acceptance of easement and processing fees from Spire, Inc., and authorizing the County Executive to execute a Permanent Easement in favor of Spire, Inc.

ORDINANCE NO. 5081, March 5, 2018

INTRODUCED BY Tony Miller, County Legislator

WHEREAS, Spire, Inc., has a need to install a new 12-inch natural gas main under Little Blue Trace park property along the north side of Truman Road; and,

WHEREAS, the new gas line through the park will be directionally drilled underground and will result in minimal disturbance to park usage; and,

WHEREAS, the Director of Parks + Rec has recommended that the County grant the attached Permanent Easement in favor of the Spire, Inc., for this project; and,

WHEREAS, Spire, Inc., has agreed to pay the County easement and processing fees required by the County Code, totaling \$7,809.00; and,

WHEREAS, these funds are to be used for park improvements and projects; and,

WHEREAS, an appropriation is needed to place these funds in the appropriate spending account; now therefore,

BE IT ORDAINED by the County Legislature of Jackson County, Missouri, that the following appropriation from the undesignated fund balance of the 2018 Park Fund be and hereby is made:

DEPARTMENT/DIVISION	CHARACTER/DESCRIPTION	FROM	<u>TO</u>
Park Fund			
003-9999	47020 – Sale of Fixed Assets	\$7,809	
003-2810 003-2810	Undesignated Fund Balance Undesignated Fund Balance	\$7,809	\$7,809
Construction Services 003-1608	58060 – Other Improvements		\$7,809

and,

BE IT FURTHER ORDAINED by the County Legislature of Jackson County, Missouri, that the attached Permanent Easement is hereby approved and that the County Executive is hereby authorized to execute on behalf of the County the attached Easement and any other documents necessary to give effect to this Ordinance.

Effective Date: This Ordinance shall be effective immediately upon its signature by the County Executive.

Chief Deputy County Counselor County Counselor
I hereby certify that the attached ordinance, Ordinance No. 5081 of March 2018, was duly passed on, 2018 by the Jackson Cou Legislature. The votes thereon were as follows:
Yeas Nays
Abstaining Absents
This Ordinance is hereby transmitted to the County Executive for his signature.
Date Mary Jo Spino, Clerk of Legislature
I hereby approve the attached Ordinance No.5081 .
Date Frank White, Jr., County Executive
Funds sufficient for this appropriation are available from the source indicated below.
ACCOUNT NUMBER: 003 2810 ACCOUNT TITLE: Park Fund Undesignated Fund Balance
NOT TO EXCEED: \$7,809.00
2/28/18 Date Chief Administrative Officer

REQUEST FOR LEGISLATIVE ACTION

Completed by County Counselor's Office: Res/Ord No.: 5081

Sponsor(s): Tony Miller
Date: March 5, 2018

SUBJECT		
	Action Requested Resolution Ordinance	
	Project/Title: Permanent Easement for Spire Inc. along M-78 Highway appropriation of \$7,809.00 easement fees to account 003-1608-58060.	through Little Blue Trace parkland and
BUDGET		
INFORMATION	Amount authorized by this legislation this fiscal year:	\$ 7,809.00
To be completed	Amount previously authorized this fiscal year:	\$
By Requesting	Total amount authorized after this legislative action:	\$ 7,809.00
Department and	Amount budgeted for this item * (including transfers):	\$
Finance	Source of funding (name of fund) and account code number;	
	FROM: 003-9999-47020 Park Fund – Sale of Fixed Assets	\$ 7,809.00
	TO: 003-2810 Park Fund – Undesignated Fund Balance	\$7,809.00
	FROM: 003-2810 Park Fund – Undesignated Fund Balance	\$7,809.00
	TO: 1608-58060 - Park Fund – Maintenance & Operations and other	\$7,809.00
	improvements	1,9-3
A	* If account includes additional funds for other expenses, total budgeted in the account is:	S
	OTHER FINANCIAL INFORMATION:	
	☐ No budget impact (no fiscal note required)	
	Term and Supply Contract (funds approved in the annual budget); es	stimated value and use of contracts
	Department: Estimated Use: \$	stillated value and use of contract.
	Boparanent. Estanded Coo. 4	
	Prior Year Budget (if applicable):	
	Prior Year Actual Amount Spent (if applicable):	
PRIOR		
LEGISLATION	Prior ordinances and (date): None	
	Prior resolutions and (date): None	
CONTACT		
INFORMATION	RLA drafted by (name, title, & phone): Bruce Wilke, Landscape Archi	tect 503-4802
DEOLIEGE	W C d al C C P C L dec' day a cold	
REQUEST	We are requesting that the County Executive be authorized to execute the	
SUMMARY	to install a new 12" natural gas main under Little Blue Trace park proper	
50.	Highway. The new line is to upgrade service for future development. T	
	directionally drilled underground thereby causing no disturbance above	
	impact on park usage. Park staff therefore have no objection to granting the \$0.40/square foot easement fee, (\$5,809.00) and the \$2,000.00 easem	
	the fees from this action be accepted and appropriated into account 003-	
	the rees from this action of accepted and appropriated into account 003-	1000-20000.
CLEARANCE		
	Tax Clearance Completed (Purchasing & Department)	
	Business License Verified (Purchasing & Department)	
	Chapter 6 Compliance - Affirmative Action/Prevailing Wage (Coun	ty Auditor's Office)
ATTACHMENTS	Easement Request letter, Easement drawings, Easement Documents, Loc	cation Map
REVIEW	Department Director:	Date:

Finance (Budget Approval): If applicable	Date: 2/23/18
Division Manager	Date: 2-22-18
County Counselor's Office:	Date:

Fiscal Information (to be verified by Budget Office in Finance Department)

This expenditure was included in the an	nual budget.		
Funds for this were encumbered from the	ne	F1	und in
There is a balance otherwise unencumber is chargeable and there is a cash balance payment is to be made each sufficient to	e otherwise unencumbered	in the treas	sury to the credit of the fund from which
Funds sufficient for this expenditure wil	ll be/were appropriated by	Ordinance	#
Funds sufficient for this appropriation as	re available from the source	ce indicated	l below.
Account Number:	Account Title		Amount Not to Exceed:
280	Underignated Fund	Balance	\$7,809.00
This award is made on a need basis and funds for specific purchases will, of necessity	does not obligate Jackson essity, be determined as ea	County to	pay any specific amount. The availability of gency places its order.
This legislative action does not impact the	he County financially and	does not re	equire Finance/Budget approval.

EASEMENT

Jackson County, Missouri

JACKSON COUNTY, ("GRANTORS"), 415 E 12th Street, Kansas City, Missouri 64106, owners of a tract of land described as follows: Part of Fractional Section 35, Township 50 North, Range 31 West, and further described in Book 574, page 1673 as described in Instrument # I203348 of the Jackson County, Missouri Records for and in consideration of the sum of ONE AND NO/100 Dollars (\$1.00) and other valuable consideration in hand paid, the receipt of which is hereby acknowledged, does hereby grant unto SPIRE MISSOURI INC., a Missouri corporation, ("GRANTEE"), whose address is: 700 Market St., St. Louis, MO 63101, its successors, assigns, lessees and tenants forever, the right and easement to construct, operate and maintain a gas distribution system consisting of mains, piping, valves, service connections, appurtenances and above ground structures along with the right to construct, maintain, alter, inspect, repair, replace, protect, relocate, change the size of, operate and remove a cathodic protection rectifier or rectifiers, anodes and cables thereto, and appurtenances for the production of cathodic protection currents therein, in, under and across the following part of the aforesaid land, namely:

A variable width wide strip of land in the above parcel as shown on Gas Line Easements Exhibit, together with the rights to use additional space adjacent to the above described easement as may be required during construction and the right of ingress to and egress from the above described land and contiguous land owned by **Grantor**. In exercising its rights of access **Grantee** shall whenever practical, use existing roads or lanes.

Grantee, its successors and assigns, will have the right to use and control a line or lines of natural gas pipe for the circulation and distribution of natural gas for public or private use through the above described property for all proper purposes connected with the installation, use, maintenance, and replacement of the line(s) of natural gas pipe, and with the attachment thereto of the service lines of its customers. Furthermore, **Grantee**, its successors and assigns, will have the right to use and control a cathodic protection rectifier or rectifiers, anodes and cables thereto, and appurtenances for the production of cathodic protection currents therein through the above described property for all proper purposes connected with the installation, use, maintenance, and replacement of the cathodic protection rectifier or rectifiers, anodes and cables thereto, and appurtenances for the production of cathodic protection currents therein. **Grantee** has the right and privilege of removing at any time, any or all the cathodic protection rectifier or rectifiers, anodes and cables thereto, and appurtenances to produce cathodic protection currents therein without surrendering its easement rights stated herein.

Grantee has the right and privilege of removing at ay time, any or all the line of natural gas improvements without surrendering its easement rights stated herein. If the natural gas pipe to which the service line connection(s) of the undersigned is abandoned, the service line (s) and the connection(s) may be relocated to another natural gas pipe as directed by **Grantee**.

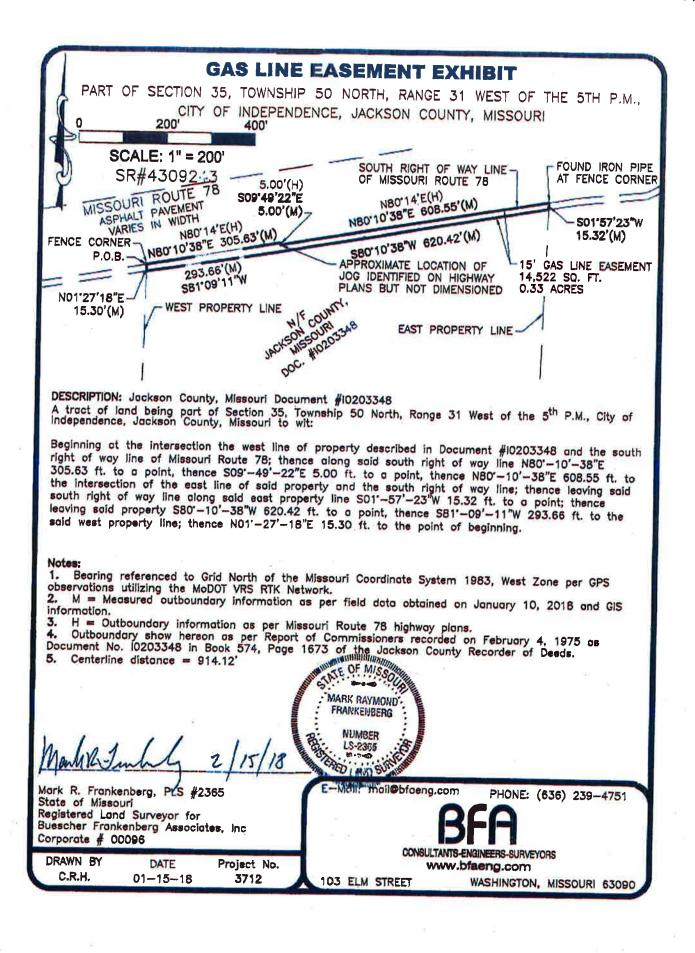
Grantors shall have the right to use and enjoy the above described lands, except as to the rights herein conveyed. Grantor agrees not to obstruct or interfere with the normal use or maintenance of such pipe line or lines and any connections to the same along with cathodic protection rectifier or rectifiers, anodes and cables thereto, and appurtenances to produce cathodic protection currents therein. The undersigned also agrees not to erect or cause to be erected any building or structure on said easement and not place fill in excess of five (5) feet on pipeline(s) or cathodic protection rectifier or rectifiers, anodes and cables thereto, and appurtenances for the production of cathodic protection currents therein, or remove overburden (cover) such that pipeline or cathodic protection rectifier or rectifiers, anodes and cables thereto, and appurtenances for the production of cathodic protection currents therein, does not have at least three (3) feet of remaining cover. Grantee shall also have the right to clear and keep clear brush, trees, shrubbery, roots and other obstructions which, in Grantee's judgment, may interfere with the safe, proper and expeditious laying, construction, maintenance, alteration, inspection, repair, replacement, protection, relocation, operation and removal of said pipe line(s), lines and facilities, cathodic protection rectifier or rectifiers, anodes and cables thereto, and appurtenances for the production of cathodic protection currents therein or any part thereof, within or upon the above described land.

Grantor further reserves the right to make other improvements it desires on, over, in or near the Easement Area and should **Grantor's** improvements plan so require, **Grantee** will remove its gas distribution system components, cathodic protection rectifier or rectifiers, anodes and cables thereto, and appurtenances for the production of cathodic protection currents therein, from the referenced Easement Area; provided however, that **Grantor** agrees to provide to **Grantee** written notice no less than 120 days before commencing work in connection with any such improvements. In connection with any such improvement, **Grantor** agrees to provide detailed information regarding such improvements to **Grantee** and to cooperate with **Grantee** to identify an alternate Easement Area owned or controlled by **Grantor** and agreeable to both parties with respect to which **Grantee** would be accorded rights substantially similar to those contemplated herein. In any such instance, the cost of removing and relocating the gas distribution system components, cathodic protection rectifier or rectifiers, anodes and cables thereto, and appurtenances to produce cathodic protection currents therein, shall be paid by the **Grantor** if the removal and relocation is made necessary by the actions of **Grantor**.

Grantor warrants and will defend the title to said easement during its existence with the **Grantee** for its use and benefit against all parties whatsoever.

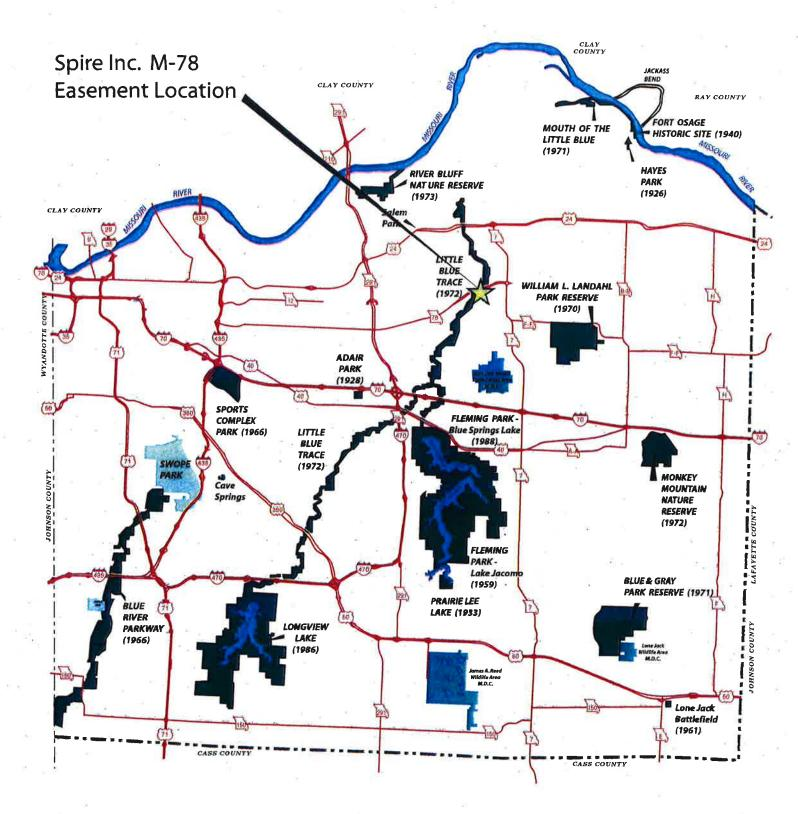
Grantee accepts this easement with the understanding and on the condition, that whenever it shall make any excavations in the above-described property the **Grantee** will properly backfill all excavations and shall restore the ground as nearly as practicable to its former condition.

JACKSON COUNTY APPROVED AS TO FORM: MISSOURI By: W. Stephen Nixon, County Counselor Executive ATTEST: By: Mary Jo Spino, Clerk of the County Legislature COUNTY ACKNOWLEDGMENT STATE OF MISSOURI State of MISSOURI On this day of, 20, before me, a Notary Public, personally appeared Frank White Jr., to me personally known, who, being by me duly sworn, did say that he is the County Executive of Jackson County, Missouri, and that he executed the above and foregoing instrument on behalf of said Jackson County, Missouri, and acknowledged the execution of same as the free and voluntary act and deed of Jackson County, Missouri. IN WITNESS WHEREOF, I have hereunto set my hand and affixed my official seal the day and year last above written. Notary Public My Commission Expires:					aused these presents to	o be signed
APPROVED AS TO FORM: MISSOURI By: W. Stephen Nixon, County Counselor Executive ATTEST: By: Mary Jo Spino, Clerk of the County Legislature COUNTY ACKNOWLEDGMENT STATE OF MISSOURI) ss. COUNTY OF JACKSON) On this day of, 20, before me, a Notary Public, personally appeared Frank White Jr., to me personally known, who, being by me duly sworn, did say that he is the County Executive of Jackson County, Missouri, and that he executed the above and foregoing instrument on behalf of said Jackson County, Missouri, and acknowledged the execution of same as the free and voluntary act and deed of Jackson County, Missouri. IN WITNESS WHEREOF, I have hereunto set my hand and affixed my official seal the day and year last above written.	by It	5	(if applicable)) the day and year firs	st above written.	£i
APPROVED AS TO FORM: MISSOURI By: W. Stephen Nixon, County Counselor Executive ATTEST: By: Mary Jo Spino, Clerk of the County Legislature COUNTY ACKNOWLEDGMENT STATE OF MISSOURI) ss. COUNTY OF JACKSON) On this day of, 20, before me, a Notary Public, personally appeared Frank White Jr., to me personally known, who, being by me duly sworn, did say that he is the County Executive of Jackson County, Missouri, and that he executed the above and foregoing instrument on behalf of said Jackson County, Missouri, and acknowledged the execution of same as the free and voluntary act and deed of Jackson County, Missouri. IN WITNESS WHEREOF, I have hereunto set my hand and affixed my official seal the day and year last above written.						1
APPROVED AS TO FORM: MISSOURI By: W. Stephen Nixon, County Counselor Executive ATTEST: By: Mary Jo Spino, Clerk of the County Legislature COUNTY ACKNOWLEDGMENT STATE OF MISSOURI) ss. COUNTY OF JACKSON) On this day of, 20, before me, a Notary Public, personally appeared Frank White Jr., to me personally known, who, being by me duly sworn, did say that he is the County Executive of Jackson County, Missouri, and that he executed the above and foregoing instrument on behalf of said Jackson County, Missouri, and acknowledged the execution of same as the free and voluntary act and deed of Jackson County, Missouri. IN WITNESS WHEREOF, I have hereunto set my hand and affixed my official seal the day and year last above written.		CYOCH COUNTY				
By:	JAU	CKSON COUNTY		9 .		
By:	APF	PROVED AS TO FOR	>NA+		IACKSON COUR	ITV
W. Stephen Nixon, County Counselor Executive ATTEST: By:			CIVI.		JACKSON COON	17,
W. Stephen Nixon, County Counselor Executive ATTEST: By:	Bv:					
ATTEST: By:	W. 8	Stephen Nixon, Coun	ty Counselor	Frank	White, Jr., County	
By:	Exe	cutive		,		
COUNTY ACKNOWLEDGMENT STATE OF MISSOURI) ss. COUNTY OF JACKSON) On this day of, 20, before me, a Notary Public, personally appeared Frank White Jr., to me personally known, who, being by me duly sworn, did say that he is the County Executive of Jackson County, Missouri, and that he executed the above and foregoing instrument on behalf of said Jackson County, Missouri, and acknowledged the execution of same as the free and voluntary act and deed of Jackson County, Missouri. IN WITNESS WHEREOF, I have hereunto set my hand and affixed my official seal the day and year last above written.	ATT	EST:				
COUNTY ACKNOWLEDGMENT STATE OF MISSOURI) ss. COUNTY OF JACKSON) On this day of, 20, before me, a Notary Public, personally appeared Frank White Jr., to me personally known, who, being by me duly sworn, did say that he is the County Executive of Jackson County, Missouri, and that he executed the above and foregoing instrument on behalf of said Jackson County, Missouri, and acknowledged the execution of same as the free and voluntary act and deed of Jackson County, Missouri. IN WITNESS WHEREOF, I have hereunto set my hand and affixed my official seal the day and year last above written.						
STATE OF MISSOURI) ss. COUNTY OF JACKSON) On this day of, 20, before me, a Notary Public, personally appeared Frank White Jr., to me personally known, who, being by me duly sworn, did say that he is the County Executive of Jackson County, Missouri, and that he executed the above and foregoing instrument on behalf of said Jackson County, Missouri, and acknowledged the execution of same as the free and voluntary act and deed of Jackson County, Missouri. IN WITNESS WHEREOF, I have hereunto set my hand and affixed my official seal the day and year last above written.	Man	y Jo Spino, Clerk of the	he County Legisla	ature		
STATE OF MISSOURI) ss. COUNTY OF JACKSON) On this day of, 20, before me, a Notary Public, personally appeared Frank White Jr., to me personally known, who, being by me duly sworn, did say that he is the County Executive of Jackson County, Missouri, and that he executed the above and foregoing instrument on behalf of said Jackson County, Missouri, and acknowledged the execution of same as the free and voluntary act and deed of Jackson County, Missouri. IN WITNESS WHEREOF, I have hereunto set my hand and affixed my official seal the day and year last above written.		= 5	y-			
STATE OF MISSOURI) ss. COUNTY OF JACKSON) On this day of, 20, before me, a Notary Public, personally appeared Frank White Jr., to me personally known, who, being by me duly sworn, did say that he is the County Executive of Jackson County, Missouri, and that he executed the above and foregoing instrument on behalf of said Jackson County, Missouri, and acknowledged the execution of same as the free and voluntary act and deed of Jackson County, Missouri. IN WITNESS WHEREOF, I have hereunto set my hand and affixed my official seal the day and year last above written.	201					
On this day of, 20, before me, a Notary Public, personally appeared Frank White Jr., to me personally known, who, being by me duly sworn, did say that he is the County Executive of Jackson County, Missouri, and that he executed the above and foregoing instrument on behalf of said Jackson County, Missouri, and acknowledged the execution of same as the free and voluntary act and deed of Jackson County, Missouri. IN WITNESS WHEREOF, I have hereunto set my hand and affixed my official seal the day and year last above written.	COL	JNTY ACKNOWLED	GMENT			
On this day of, 20, before me, a Notary Public, personally appeared Frank White Jr., to me personally known, who, being by me duly sworn, did say that he is the County Executive of Jackson County, Missouri, and that he executed the above and foregoing instrument on behalf of said Jackson County, Missouri, and acknowledged the execution of same as the free and voluntary act and deed of Jackson County, Missouri. IN WITNESS WHEREOF, I have hereunto set my hand and affixed my official seal the day and year last above written.	STA	TE OF MISSOURI)			
On this	COL	INTY OF JACKSON) ss.			
personally appeared Frank White Jr., to me personally known, who, being by me duly sworn, did say that he is the County Executive of Jackson County, Missouri, and that he executed the above and foregoing instrument on behalf of said Jackson County, Missouri, and acknowledged the execution of same as the free and voluntary act and deed of Jackson County, Missouri. IN WITNESS WHEREOF, I have hereunto set my hand and affixed my official seal the day and year last above written.			,			
sworn, did say that he is the County Executive of Jackson County, Missouri, and that he executed the above and foregoing instrument on behalf of said Jackson County, Missouri, and acknowledged the execution of same as the free and voluntary act and deed of Jackson County, Missouri. IN WITNESS WHEREOF, I have hereunto set my hand and affixed my official seal the day and year last above written. Notary Public				, 20, I	before me, a Notar	y Public,
executed the above and foregoing instrument on behalf of said Jackson County, Missouri, and acknowledged the execution of same as the free and voluntary act and deed of Jackson County, Missouri. IN WITNESS WHEREOF, I have hereunto set my hand and affixed my official seal the day and year last above written. Notary Public	ners	n. did say that he is t	the County Execu	tive of Jackson Ce	n, wno, being by m ou ntv. Missouri. a n	e duly d that he
Missouri, and acknowledged the execution of same as the free and voluntary act and deed of Jackson County, Missouri. IN WITNESS WHEREOF, I have hereunto set my hand and affixed my official seal the day and year last above written. Notary Public	pers swor	ع المساعد المس		ant on babalf of a	aid Jackson County	<i>'</i> . *
deed of Jackson County, Missouri. IN WITNESS WHEREOF, I have hereunto set my hand and affixed my official seal the day and year last above written. Notary Public	swor exec	tuted the above and t	foregoing instrume	ent on behalf of Sa		ot and
seal the day and year last above written. Notary Public	swor exec Miss	ouri, and acknowledg	ged the execution	of same as the fr	ee and voluntary at	ol anu
Notary Public	swor exec Miss	ouri, and acknowledg I of Jackson County,	ged the execution Missouri.	of same as the fro		,,,
	swor exec Miss deed	ouri, and acknowledg d of Jackson County, IN WITNESS WHE	ged the execution Missouri. EREOF, I have he	of same as the fro		χ.
	swor exec Miss deed	ouri, and acknowledg d of Jackson County, IN WITNESS WHE	ged the execution Missouri. EREOF, I have he	of same as the fro		,,,
	swor exec Miss deed	ouri, and acknowledg d of Jackson County, IN WITNESS WHE	ged the execution Missouri. EREOF, I have he tabove written.	of same as the front of same as the front of set my har		χ.
	swor exec Miss deed seal	ouri, and acknowledged of Jackson County, IN WITNESS WHE the day and year last	ged the execution Missouri. EREOF, I have he tabove written.	of same as the front of same as the front of set my har		χ.
	swor exec Miss deed seal	ouri, and acknowledged of Jackson County, IN WITNESS WHE the day and year last	ged the execution Missouri. EREOF, I have he tabove written.	of same as the front of same as the front of set my har		74
	swor exec Miss deed seal	ouri, and acknowledged of Jackson County, IN WITNESS WHE the day and year last	ged the execution Missouri. EREOF, I have he tabove written.	of same as the front of same as the front of set my har		χ.





Jackson County Park System



Jackson County, Missouri

Supplemental Appropriation Request Jackson County, Missouri

Funds sufficient for this appropriation are available from the source indicated below.

Date:	February 23, 2018			ORD# 5081
Depa	rtment / Division	Character/Description	From	То
Park Fund -	003			
9999		47020 - Sale of Fixed Assets	\$ 7,809	\$ -
2810		Undesignated Fund Balance	*	7,809
2810	-9	Undesignated Fund Balance	7,809	
1608 - Const	rution Services	58060 - Other Improvements		7,809
		2	8	
			1)	
-			13-11-1-1-1-1-1-1-1-1-1-1-1-1-1-1-1-1-1	8 4
	T			
			19	11
20	,		\$ 7,809	\$ 7,809

County Auditor / Budget Officer



formerly The Laclede Group

Spire Inc. 7500 E. 35th Terrace Kansas City, MO 64129

February 16th, 2018

Michelle Newman

Director, Jackson County Parks + Rec

22807 Woods Chapel Road

Blue Springs, Missouri 64015

Ms. Newman,

Spire Missouri, Inc. is currently working on a project to install approximately 158,00 feet of 12" Gas Main. From the intersection of Truman Road and the south side of MO-78 Hwy east to the east side of MO-7 Hwy. In order to complete this project, we are requesting an easement along the south side of MO-78 Hwy on property which is owned by Jackson County, Missouri.

Attached you will find:

- Engineered scaled drawings of proposed overall scope of the project in Plan-view,
- Engineered scaled drawings of requested easement in Profile view.
- Legal descriptions of the proposed easement.
- Permanent Easement documents with County signature format.
- River bore profile.
- W-9

As stated in your easement policy in Ord. 3710, we will compensate you \$7809.00 (14,522 sq. ft. X \$.40 (\$5,809.00) + \$2,000.00 easement fee). This fee will be payable to Jackson County Parks + Recreations.

We look forward to the continuation of our project. If you have any further questions or concerns, please let me know.

Sincerely,

David Brice

Right of Way Agent

Spire Missouri, Inc.

IN THE COUNTY LEGISLATURE OF JACKSON COUNTY, MISSOURI

AN ORDINANCE appropriating \$189,761.00 from the undesignated fund balance of the 2018 Sheriff's Revolving Fund for office area improvements at the Albert A. Riederer Criminal Justice Center.

ORDINANCE NO. 5082, March 5, 2018

INTRODUCED BY Alfred Jordan, County Legislator

WHEREAS, the Sheriff's Office desires to provide for office area improvements at the Albert A Riederer Criminal Justice Center, utilizing the services of an existing term and supply vendor; and,

WHEREAS, an appropriation is necessary to place the funds needed for this project in the proper spending account; now therefore,

BE IT ORDAINED by the County Legislature of Jackson County, Missouri, that the following appropriation from the undesignated fund balance of the 2018 Sheriff's Revolving Fund be and hereby is made:

DEPARTMENT/DIVISION	CHARACTER/DESCRIPTION	<u>FROM</u>	<u>TO</u>
Sheriff's Revolving Fund Sheriff			
048-2810	Undesignated Fund Balance	\$189,761	
048-4201	58060 - Other Improvements		\$189,761

Effective Date: This ordinance shall be effective immediately upon its signature by the County Executive. APPROVED AS TO FORM: I hereby certify that the attached ordinance, Ordinance No. 5082 introduced on March 5, 2018, was duly passed on______, 2018 by the Jackson County Legislature. The votes thereon were as follows: Nays Yeas Abstaining _____ Absent This Ordinance is hereby transmitted to the County Executive for his signature. Mary Jo Spino, Clerk of Legislature Date I hereby approve the attached Ordinance No.5082. Frank White, Jr., County Executive Date Funds sufficient for this appropriation are available from the source indicated below. ACCOUNT NUMBER: 048 2810 Sheriff's Revolving Fund ACCOUNT TITLE:

Chief Administrative Officer

Undesignated Fund Balance

\$189,761.00

NOT TO EXCEED:

2/28/18

REQUEST FOR LEGISLATIVE ACTION

Completed by County Counselor's Office:
Ress/Ord No.: 5082
Sponsor(s): Alfred Jordan

Date:

March 5, 2018

SUBJECT	Action Requested Resolution Ordinance				
-	Project/Title: A Resolution authorizing the transfer of \$1 Revolving Fund (048) to Other Improvements 048-4201-Riederer Building (1315 Locust KC,MO). The construction Clay St. Weston, MO 64098.	-58060 for office area impr	rovements at the Albert		
BUDGET INFORMATION To be completed By Requesting Department and Finance	Amount authorized by this legislation this fiscal year: \$189,761.00 Amount previously authorized this fiscal year: \$0 Total amount authorized after this legislative action: \$189,761.00 Amount budgeted for this item * (including \$0 transfers): Source of funding (name of fund) and account code # FROM: Undesignated fund balance from fund#048 \$189,761.00 *If account includes additional funds for other expenses, total budgeted in the account is: \$ OTHER FINANCIAL INFORMATION: No budget impact (no fiscal note required) Term and Supply Contract (funds approved in the annual budget); estimated value and use of contract: Department: Estimated Use: \$ Prior Year Budget (if applicable): Prior Year Actual Amount Spent (if applicable):				
PRIOR LEGISLATION	Prior ordinances and (date): Prior resolutions and (date):				
CONTACT INFORMATION	RLA drafted by Captain Scott Goodman Jackson County Sheriff's Office Commander (816) 541-8017.				
REQUEST SUMMARY	Project/Title: A Resolution authorizing the transfer of \$189,761.00 from the Undesignated Sheriff's Office Revolving Fund (048) to Other Improvements 048-4201-58060 for office area improvements at the Albert Riederer Building (1315 Locust KC,MO). The construction project to be completed by Ideal Construction 200 Clay St. Weston, MO 64098.				
CLEARANCE	Tax Clearance Completed (Purchasing & Department Business License Verified (Purchasing & Department Chapter 6 Compliance - Affirmative Action/Prevailing	nt)	's Office)		
ATTACHMENTS					

		00				
REVIE	W	Department Director:	e Du	1.	Date:	
		Finance (Budget Approv	al)://		Date: 2/20/8	
		Division Manager:			Date:	
		County Counselor's Offi	ce:		Date:	
Fiscal	Informatio	on (to be verified by B	udget Office in Finance Depart	ment)		
	This expend	diture was included in the	annual budget.			
	Funds for the	for this were encumbered from the Fund in				
	is chargeab	le and there is a cash balar	nbered to the credit of the appropriation ace otherwise unencumbered in the treat to provide for the obligation herein a	easury to the credit of the		
	Funds suffi	cient for this expenditure	will be/were appropriated by Ordinan	ce#		
Ø	Funds suffi	cient for this appropriation	n are available from the source indicat	ed below.		
	Account N	lumber:	Account Title:	Amount Not to Exceed:		
	28	710	Undergrated Fund Balance	\$189,761		
			nd does not obligate Jackson County t ecessity, be determined as each using		at. The availability of	

This legislative action does not impact the County financially and does not require Finance/Budget approval.

Supplemental Appropriation Request Jackson County, Missouri

Funds sufficient for this appropriation are available from the source indicated below.

Date:	February 22, 2018			ORD# 5082
De	epartment / Division	Character/Description	From	То
Sheriff's I	Revolving Fund - 048			
2810		Undesignated Fund Balance	\$ 189,761	\$ =
4201 - Sho	eriff	58060 - Other Improvements	;	189,761
,				
	-			
		·		
	e			
		, <u> </u>		
	1		\$ 189,761	\$ 189,761

County Auditor / Budget Officer



TO: Sheriff Sharp

FROM: Captain Scott Goodman

DATE: 02-20-18

SUBJECT: Quotes for 1315 Construction Project

Sir,

We have received the following quotes and with your approval, we will compose an RLA to transfer the funds from the Sheriff's Office Revolving Fund (048) to Other Improvements 048-4201-58060.

- Ideal Construction \$152,421.05
- Staples Filing System \$35,565.72
- Graybar Lighting \$1,773.80

o Total Cost - \$189,760.57

Captain Scott Goodman

Jackson County Sheriff's Office

Staff Services Commander

Scott Goodman

From:

Sharon M. Clay

Sent:

Wednesday, February 14, 2018 4:42 PM

To:

Michael Sharp

Cc:

Scott Goodman; Ben Kenney; David D. Epperson; Russell R. Beach; Brian Gaddie; Joseph

Tomlinson

Subject:

Intel & SORE Office Revised Quote Package & Update

Attachments:

Est_496_from_Ideal_Construction_Services_Inc_10880.pdf; Graybar Quotation2 -

229400466.pdf; 20180131_Quote_0005629964.pdf

Attached are the updated project quotes- cost breakdown:

Ideal Construction, re-negotiated price able to be reduced by 10% only: \$152,421.05

• Light Fixtures, Graybar: \$1,773.80 • Staples Filing System: \$35,565.72

Total for these items: \$189,760.57

• Furnishings (all workstations, credenza, cubicle wall): not yet included;

I have talked to Gerry Kliethermes at Missouri Vocational Enterprises (573-522-2926; https://doc.mo.gov/mve/html/contact.html) and will be working with him to see if we can get quotes for the workstation furniture and wall items. He told be because there is a holiday on Monday, the techs who design the furniture/workstations might be able to get us back a list and quote for these by later next week 02/21-02/23. When I get this information back, I will send it.

Meanwhile I will collaborate with Sgt. Beach and Steven Prescott to build a construction schedule for this project. After a PO is secured, it will take 2-3 weeks to order items and work can usually begin as soon as three weeks after the PO.

Thanks,

Sharon M. Clay, R.A., NCARB | Project Manager, Facilities Management Division

Department of Public Works, Jackson County, Missouri | 303 W. Walnut, Independence, MO 64050 Office: 816.881.4491 | Cell: 816.810.1148 | Fax: 816.881.4448 | Email: smclay@jacksongov.org

Registered Architect: Licensed in Missouri

Bid

Date	Bid #
2/9/2018	496

Name / Address	
Sharon M. Clay	
	27

Job Description

Project Terms

1315 SORE office remodel Net 30

Description	Qty	U/M	Rate	Total
General conditions:	1		10,698.732	10,698.73
Mobilization	1			
Supervision / Coordination	1			
• Insurance				
Demo:	1		5,900.00	5,900.00
• Dumpster disposal				
1st Floor scope of work includes:	1			
Demo lights and Ceiling tiles				
Demo carpet and base				
Demo ceiling, sheet rock, and outlets in the interrogation room				
Demo Select walls as needed and shown on the prints				
• Demo doors and frames and hardware Owner save if	1		30	
2nd Floor Scope of work includes: • Demo Flooring and base				
Demo Ceiling tile				
Demo Select walls as needed and shown on the prints				
Dono Bolost want as needed and shown on the prints				
	- 1			
	1 1			
	1 1			
	- 1			
145				
	1 1		i	

Signature / date

Phone #	Fax#	E-mail
8168098525	8163864055	stevenprescott@rocketmail.com

Total

Bid

Date	Bid #
2/9/2018	496

Terms

Net 30

Total

20,345.38

Name / Address					
Sharon M. Clay					
				Job Description	n
			Pro	ject	
			1315 SORE (office remodel	
Description	Qty	/	U/M	Rate	
Carpentry: 1st Floor Scope of Work Includes: • Build out office as shown on the prints. The interrogation room walls to the deck with sound batts, sound rock both sides, and double stud wall with air gap and sound caulking. Install framing and sound rock for the ceiling in the interrogation room with sound batts on top.		i		20,345.3	38

2nd Floor Scope of Work Includes:

Make pass thought window functional
Patch and repair walls as needed
Install doors and hardware

- Build out office as shown on the prints. The interrogation room walls to the deck with sound batts, sound rock both sides, and double stud wall with air gap and sound caulking. Install framing and sound rock for the ceiling in the interrogation room with sound batts on top.
- Patch and repair walls as needed
- · Install doors and hardware
- •Replace all ceiling tiles touch up and repair grid as needed.

• Replace all ceiling tiles touch up and repair grid as needed.

Total

Signature / date

Phone #	Fax#	E-mail
8168098525	8163864055	stevenprescott@rocketmail.com

Bid

Date	Bid #
2/9/2018	496

Name / Address	
Sharon M. Clay	11 11 11

Project Terms

1315 SORE office remodel Net 30

Description	Qty	U/M	Rate	Total
HVAC: 1st Floor Scope of Work Includes: • Demo radiant heat unit in file room • Demo duct work • Furnish and install two (2) ductless mini-splits units. see specs provided. • Furnish and install cooling only VAV for interrogation room • Startup and check operation of supplied items • Furnish and install new diffuser and cold air return in interrogation room. 2nd Floor Scope of Work Includes: • Demo one (1) existing VAV box • Furnish and install one (1) Fan powered VAV with hot water heat (hot water control valve by Owner) • Furnish and install one (1) cooling only VAV for corner office • Demo duct work as needed • Furnish and install new duct work • Startup and check operation of supplied items	1		36,340.00	36,340.00
Electrical: Electrical Scope per print provided • Provide and install 3- 60 amp 600v time delay fuses in a spare 60 3 pole disconnect at the high Voltage switch gear in lower level. • Install 30k 480 volt primary 120/208-volt 3 phase 4 wire secondary transformer next to CAMP Gear • Install Sub panel on the 2nd floor. 100 amp 120/208-volt up stairs • Install lighting and switching as needed on the first floor in the office remodel • Install Outlets in offices	Ĭ		38,445.00	38,445.00

Signature / date

Phone #	Fax#	E-mail
8168098525	8163864055	stevenprescott@rocketmail.com

Page 3

Total

Bid

Date	Bid#
2/9/2018	496

Name / Address	*
Sharon M. Clay	

Job Description

Project Terms

1315 SORE office remodel Net 30

Description	Qty	U/M	Rate	Total
 Demo electrical for existing HVAC Add Two Poke through Power and data for stations in the open office area. 2nd floor. One with double ganged outlets and the other with 3 double gang (if that needs extra poke troughs we can add them.) Re balance the Electrical for the space on the (second floor). Add outlets for Refrigerator, microwave (second floor) Hardwire furniture whips for furniture, (owner provided whips) (second floor) Demo and move electrical in walls that need to move, add outlets in new wall and switch lights accordingly. Provide Power as needed for new HVAC. Details to come Data Provide (2) Cat 6 network cables (9) locations throughout Ground floor to existing patch panel re use patch panel and existing path ways Provide (2) Cat 6 network cables (12) locations throughout 2nd floor to existing patch panel re use patch panel and existing path ways Provide (2) Cat 6 network cables (12) locations throughout 2nd floor to existing patch panel re use patch panel and existing path ways Security Move Camera that views safe, Coordinate to make sure that it views the safe. **Notes:** Owner provide furniture whips Light Fixtures Provided by owner 				
(3)				

Signature / date

Phone #	Fax#	E-mail
8168098525	8163864055	stevenprescott@rocketmail.com

Total

Bid

Date	Bid#				
2/9/2018	496				

Name / Address	
Sharon M. Clay	

Job Description

Project Terms

1315 SORE office remodel Net 30

Description	Qty	U/M	Rate	Total
Move safe	1		750.00	750.00
Plumbing: • Demo floor drain back to stopping point located in the office #2 on the second floor • Fill Floor drain and level out the dip in the floor slightly	1		670.00	670.00
Flooring: • Install "Bending Earth, Datum/BT284, 7688 Ore, Colorstrand SD Nylon, Tufted 24x24 Solution Dyed Nylon Modular Carpet Tile on EcoFlex ICT by Declare, Mohawk Group. on the first and second floor. Install standard 4" rubber base. • Minimal prep and floor repair	1		11,290.48	11,290.48
Painting: • Paint all walls, New walls Prime and 2 Coats. • Finnish doors to match existing • Paint door frames to match existing	1		5,460.00	5,460.00

Total

Signature / date

Phone # Fax #		E-mail
8168098525	8163864055	stevenprescott@rocketmail.com

Page 5

Bid

\$152,421.05

Date	Bid #
2/9/2018	496

Name / Address	
Sharon M. Clay	

Job Description Project Terms

1315 SORE office remodel Net 30

Description	Qty	U/M	Rate	Total
Doors and frames: • First Floor -(3) 3-0,7-0 unfinished red oak plan sliced doors kd frames, Prep for 3 hinges and 1 Cylindrical boar lock -Doors prepped for 3 Standard heavy duty hinges -Schlage ND Series locket 626 finish -Keyed to match customers existing Keys -On interrogation room door use sound seals • Second Floor -(2) 3-0,7-0 unfinished red oak plan sliced doors kd frames, Prep for 3 hinges and 1 Cylindrical boar lock -Doors prepped for 3 Standard heavy duty hinges -Schlage ND Series lock set 626 finish -Keyed to match customers existing Keys	1		8,665.00	8,665.00
Profit **NOTES** • Furniture (old and new) demo, disposal and installation. • Light fixtures are provided by owner • Filing system provided/ installed by others		2	13,856.459	13,856.46

Phone #	Fax#	E-mail
8168098525	8163864055	stevenprescott@rocketmail.com

Page 6

Total



1221 E 13TH ST KANSAS CITY MO 64106-3116 Phone: 816-329-5600 Fax: 816-221-3510

To:

JACKSON COUNTY DEPT CORR-ELEC

ATTN: MARVIN WALKER

1300 CHERRY ST

KANSAS CITY MO 64106

Attn:

SHARON

Phone: (816) 881-4200

Fax:

Email: john.brimer@graybar.com

Date:

Date:

Proj Name:

GB Quote #:

0229400466

02/08/2018

Release Nbr:

Purchase Order Nbr:

Additional Ref#

Valid From:

02/07/2018

Valid To:

03/09/2018

Contact:

JOHN BRIMER

Email:

john.brimer@graybar.com

Proposal

We Appreciate Your Request and Take Pleasure in Responding As Follows

ltem	Item/Type	Quantity	Supplier	Catalog Nbr	Description	Price	Unit	Ext.Price
100		24 EA	COOPER LTG GROUP	22FP4240C 2X2 PANEL 40K		\$62.34	1	\$1,496.16
200		2 EA	COOPER LTG GROUP	14FP4240C 1X4 PANEL 40K		\$84.42	1	\$168.84
300		1 EA	WATTSTOPPER	R RH4FBL3PTC	LED/FLUOR DIMMR 0-10V SINGLE POLE/3-WAY	\$47.05	1	\$47.05
GB Part	#: 25881841	UPC #: 78	3500705331					
400		2 EA	COOPER LTG GROUP	APX7R	ALL PRO SELF POWER RED EXIT	\$20.65	1	\$41.30
GB Part	#: 25371515	5 UPC #: 08	3008356653					
500		1 EA	COOPER LTG GROUP	APEL	TWO HEAD EBU LED	\$20.45	1	\$20.45
GB Part	#: 25372176	UPC #: 08	008356650					

This equipment and associated installation charges may be financed for a low monthly payment through Graybar Financial Services (subject to credit approval). For more information call 1-800-241-7408 to speak with a leasing specialist.

To learn more about Graybar, visit our website at www.graybar.com

24-Hour Emergency Phone#: 1-800-GRAYBAR

To: JACKSON COUNTY DEPT CORR-ELEC

ATTN: MARVIN WALKER 1300 CHERRY ST

KANSAS CITY MO 64106

Attn: SHARON

EC

02/08/2018

Proj Name: GB Quote #:

Date:

0229400466

Proposal

We Appreciate Your Request and Take Pleasure in Responding As Follows

Total in USD (Tax not included):

\$1,773.80

This equipment and associated installation charges may be financed for a low monthly payment through Graybar Financial Services (subject to credit approval), For more information call 1-800-241-7408 to speak with a leasing specialist.

To learn more about Graybar, visit our website at www.graybar.com

24-Hour Emergency Phone#: 1-800-GRAYBAR

To: JACKSON COUNTY DEPT CORR-ELEC

ATTN: MARVIN WALKER 1300 CHERRY ST

KANSAS CITY MO 64106

Attn: SHARON

Date:

02/08/2018

Proj Name: GB Quote #:

0229400466

Proposal

We Appreciate Your Request and Take Pleasure in Responding As Follows

GRAYBAR ELECTRIC COMPANY, INC. TERMS AND CONDITIONS OF SALE

- 1. ACCEPTANCE OF ORDER; TERMINATION Acceptance of any order is subject to credit approval and acceptance of order by Graybar Electric Company, Inc. ("Graybar") and, when applicable, Graybar's suppliers. If credit of the buyer of the goods ("Buyer") becomes unsatisfactory to Graybar, Graybar reserves the right to terminate upon notice to Buyer and writhout liability to Graybar.
- 2, PRICES AND SHIPMENTS Unless otherwise quoted, prices shall be those in effect at time of shipment, which shall be made F,O,B, shipping point, prepaid and bill,
- 3, RETURN OF GOODS Credit may be allowed for goods returned with prior approval, A deduction may be made from credits issued to cover cost of handling.
- 4. TAXES Prices shown do not include sales or other taxes imposed on the sale of goods. Taxes now or hereafter imposed upon sales or shipments will be added to the purchase price. Buyer agrees to reimburse Graybar for any such tax or provide Graybar with acceptable tax exemption certificate.
- 5. DELAY IN DELIVERY Graybar is not to be accountable for delays in delivery occasioned by acts of God, failure of its suppliers to ship or deliver on time, or other circumstances beyond Graybar's reasonable control. Factory shipment or delivery dates are the best estimates of our suppliers, and in no case shall Graybar be liable for any consequential or special damages arising from any delay in shipment or delivery.
- 6. LIMITED WARRANTIES Graybar warrants that all goods sold are free of any security interest and will make available to Buyer all transferable warranties (including without limitation warranties with respect to intellectual property intringement) made to Graybar by the manufacturer of the goods. GRAY BAR MAKES NO OTHER EXPRESS OR IMPLIED WARRANTIES. AND SPICIFICALLY DISCLAIMS ALL IMPLIED WARRANTIES INCLUDING BUT NOT LIMITED TO THE IMPLIED WARRANTIES OF MERCHANTABILITY AND FITNISS FOR PURPOSE. UNLESS OTHERWISE AGREED IN WRITING BY AN AUTHORIZED REPRESENT ATTIVE OF GRAYBAR, PRODUCTS SOLD HEREUNDER ARE NOT INTENDED FOR USE IN ON IN CONNECTION WITH (1) ANY SAFETY APPLICATION OR THE CONTAINMENT AREA OF A NUCLEAR FACILITY OR (2) IN A HEALTHCARE APPLICATION, WHERE THE GOODS HAVE POTENTIAL FOR DIRECT PATIENT CONTACT OR WHERE A SIX (6) FOOT CLEAR FACILITY OR (2) IN A HEALTHCARE APPLICATION, WHERE THE GOODS HAVE POTENTIAL FOR DIRECT PATIENT CONTACT OR WHERE A SIX (6)
- 7. LIMITATION OF LIABILITY Buyer's remedies under this agreement are subject to any limitations contained in manufacturer's terms and conditions to Graybar, a copy of which will be furnished upon written request. Furthermore, Graybar's liability shall be limited to either repair or replacement of the goods or refund of the purchase price, all at Graybar's option, and IN NO CASE SHALL GRAYBAR BE LIABLE FOR INCIDENTAL, SPECIAL, OR CONSEQUENTIAL DAMAGES. In addition, claims for shortages, other than loss in transit, must be made in writing not more than five (5) days after receipt of shipment.
- 8. WAIVER The failure of Graybar to insist upon the performance of any of the terms or conditions of this agreement or to exercise any right hereunder shall not be deemed to be a waiver of such terms, conditions, or rights in the future, nor shall it be deemed to be a waiver of any other term, condition, or right under this agreement.
- 9. MODIFICATION OF TERMS AND CONDITIONS These terms and conditions supersede all other communications, negotiations, and prior oral or written statements regarding the subject matter of these terms and conditions. No change, modification, rescission, discharge, abandonment, or wavver of these terms and conditions shall be binding upon Graybar unless made in writing and signed on its behalf by a duly authorized representative of Graybar. No conditions, usage of trade, course of dealing or performance, understanding or agreement, purporting to modify, vary, explain, or supplement these terms and conditions shall be binding unless hereafter made in writing and signed by the party to be bound. Any proposed modifications or additional terms are specifically rejected and deemed an attenual alteration hereof. If this document shall be deemed an acceptance of a prior offer by Buyer, such acceptance of a specifically rejected.
- 10, REELS When Graybar ships returnable reels, a reel deposit may be included in the invoice. The Buyer should contact the nearest Graybar service location to return reels.
- 11. CERTIFICATION Graybar hereby certifies that these goods were produced in compliance with all applicable requirements of Sections 6, 7, and 12 of the Fair Labor Standards Act, as amended, and of regulations and orders of the United States Department of Labor issued under Section 14 thereof. This agreement is subject to Executive Order 11246, as amended, the Rehabilitation Act of 1973, as amended, the Vietnam Veterans' Readjustment Assistance Act of 1974, as amended, E.O. 13496, 29 CFR Part 471, Appendix A to Subpart A, and the corresponding regulations, to the extent required by law. 41 CFR 60-1.4, 60-741.5, and 60-250.5 are incorporated herein by reference, to the extent legally required.
- 12 FOREIGN CORRUPT PRACTICES ACT Buyer shall comply with applicable laws and regulations relating to anti-corruption, including, without limitation, (i) the United States Foreign Corrupt Practices Act (FCPA) (15 U.S.C. \$678de-I. et., seq.) irrespective of the place of performance, and (ii) laws and regulations implementing the Organization for Economic Cooperation and Development's Convention on Combating Bribery of Foreign Public Officials in International Business Transactions, the U.N. Convention Against Corruption, and the Inter-American Convention Against Corruption in Buyer's country or any country where performance of this agreement or delivery of goods will occur.
- 13. ASSIGNMENT Buyer shall not assign its rights or delegate its duties hereunder or any interest herein without the prior written consent of Graybar, and any such assignment, without such consent, shall be void.
- 14. GENERAL PROVISIONS All typographical or clerical errors made by Graybar in any quotation, acknowledgment or publication are subject to correction. This agreement shall be governed by the laws of the State of Missouri applicable to contracts to be formed and fully performed within the State of Missouri, without giving effect to the choice or conflicts of law provisions thereof. All suits arising from or concerning this agreement shall be filed in the Circuit Court of X. Louis Country, Missouri, or the United States District Of Missouri, and no other place unless otherwise determined in Graybar's sole discretion. Buyer hereby irrevocably consents to the jurisdiction of such court or courts and agrees to appear in any such action upon written notice thereof.
- 15. PAYMENT TERMS Payment terms shall be as stated on Graybar's invoice or as otherwise mutually agreed. As a condition of the sales agreement, a monthly service charge of the lesser of 1-1/2% or the maximum permitted by law may be added to all accounts not paid by net due date. Visa, MasterCard, American Express, and Discover credit cards are accepted at point of purchase only.
- 16. EXPORTING Buyer acknowledges that this order and the performance thereof are subject to compliance with any and all applicable United States laws, regulations, or orders. Buyer agrees to comply with all such laws, regulations, and orders, including, if applicable, all requirements of the International Traffic in Arms Regulations and/or the Export Administration Act, as may be amended. Buyer further agrees that if the export laws are applicable, it will not disclose or re-export any technical data received under this order to any countries for which the United States government requires an export license or other supporting documentation at the time of export or transfer, unless Buyer has obtained prior written authorization from the United States Office of Export Control or other authority responsible for such matters.

-		
Signed:		

This equipment and associated installation charges may be financed for a low monthly payment through Graybar Financial Services (subject to credit approval). For more information call 1-800-241-7408 to speak with a leasing specialist.

To learn more about Graybar, visit our website at www.graybar.com

24-Hour Emergency Phone#: 1-800-GRAYBAR

STAPLES

Business Advantage

SOLD TO: SHARON CLAY JACKSON COUNTY SORE 1315 LOCUST - 2ND FLOOR KANSAS CITY, MO 64106 816 881-4491 1400 N. Cambridge Ave. Kansas City, MO 64120 Phone: (816) 504-2100 Fax: (816) 504-2530

OLIOTE NO DATE CUSTOMED DO NO CUSTOMED NO SALESDEDSON

QUOTATION

Job: 0005629964 Page: 1

SHIP TO:

SHARON CLAY JACKSON COUNTY SORE 1315 LOCUST - 2ND FLOOR KANSAS CITY, MO 64106 816 881-4491

QUOTE NO		DATE CUSTON		MER PO NO CUSTOMER NO SAL		ESPERSON		
000	05629964 01/31/18			F00000032 Jo		ohn Konon		
LINE	QUANTITY	CATALOG NO	/ VENDOR		DESCRIPTION		UNIT SELL	EXTENSION
		CUSTOMER SIGNER PURCHASE PR	ODUCTS ANI IS SUBJECT S & CONDITION SS NOTED O	ITHORIZES S D SERVICES TO STAPLES DNS. QUOTE THERWISE.	CONTAINED S WORKPLACE IS GOOD FOR			
0001	1	STAPLES BUS			PA CONTRACT PRICING I COLOR - DESERT SAG	****** E *****	.00	.00
0002	3	A35CH5 MAYLINE COMP		nt/End Pan	rd Holders for Upri el; Package of 5		57.64	172.92
0003	2	EF1276L MAYLINE COMP		2"W x 76"H	Closed L Upright		40.04	80.08
0004	2	EF1276OP MAYLINE COMP	UIU UIU	2"W Х 76"Н	Open T Upright		35.64	71.28
0005	14	EF2476L MAYLINE COMP		ŀ"W x 76"H	Closed L Upright		53.68	751.52
0006	14	EF2476OP MAYLINE COMP		ŀ"W X 76"H	Open T Upright		42.24	591.36
0007	48	EF4211SSB MAYLINE COMP		2"W Bottom LGA	Shelf Support,		5.28	253.44
8000	336	EF4211SSPT MAYLINE COMP		2"W Shelf :	Support, 11GA		5.28	1774.08
0009	21	EF4212S MAYLINE COMP		2"W x 12"D	Slotted Shelf		13.20	277.20
0010	3	EF4212U MAYLINE COMP		2"W x 12"D	Unslotted Shelf		13.20	39.60

ACCEPTED BY	TITLE	DATE

STAPLES

Business Advantage

SHARON CLAY

816 881-4491

JACKSON COUNTY

1315 LOCUST - 2ND FLOOR

KANSAS CITY, MO 64106

SOLD TO:

SORE

1400 N. Cambridge Ave. Kansas City, MO 64120 Phone: (816) 504-2100 Fax: (816) 504-2530

QUOTATION

Job: 0005629964

Page: 2

SHIP TO:

SHARON CLAY JACKSON COUNTY SORE 1315 LOCUST - 2ND FLOOR KANSAS CITY, MO 64106 816 881-4491

C	UOTE NO	DATE	CUSTO	MER PO NO	CUSTOMER NO	SAL	ESPERSON	al Davie
00	05629964	01/31/18			F000000032	Jo	hn Konon	
LINE	QUANTITY	CATALOG N	O / VENDOR		DESCRIPTION		UNIT SELL	EXTENSION
0011	147	EF4224S MAYLINE CO	MPANY	42"W x 24"D	Slotted Shelf		25.52	3751.44
0012	21	EF4224U MAYLINE CO	MPANY	42"W x 24"D	Unslotted Shelf		23.32	489.72
0013	168	EF42CS MAYLINE CO	MPANY	42"W Common	Stop		4.40	739.20
0014	40	F12DV24 MAYLINE CO	MPANY	12"D Adjust 24-Pack	able File Divider,		69.96	2798.40
0015	147	F24SRA MAYLINE CO	MPANY	Shelf Reinf	orcement; 24"D		4.84	711.48
0016	6	MADS6048 MAYLINE CO	MPANY	I	; 60"W x 48"D arpeted Deck		250.36	1502.16
0017	6	MADS6648 MAYLINE CO	MPANY	1	; 66"W x 48"D arpeted Deck		250.36	1502.16
0018	6	MDWT13 MAYLINE CO	MPANY	13" Deck Tr C C	im; 48"L arpeted Trim		51.48	308.88
0019	1	MSR28 MAYLINE CO	MPANY	Standard Ra	mp; 28"L		62.48	62.48
0020	5	MSR48 MAYLINE CO	MPANY	Standard Ra	mp; 48"L		62.48	312.40
0021	3	MT28S MAYLINE CO	MPANY	Starter Tra	ck; 28"L		146.08	438.24
0022	15	MT48A MAYLINE CO	MPANY	Adder Track	; 48"L		121.88	1828.20
	je.							

_	CCEPTED BY	TITLE	DATE
	3321 123 31	11122	DATE

STAPLES

Business Advantage

SHARON CLAY

816 881-4491

JACKSON COUNTY

1315 LOCUST - 2ND FLOOR

KANSAS CITY, MO 64106

SOLD TO:

SORE

1400 N. Cambridge Ave. Kansas City, MO 64120 Phone: (816) 504-2100 Fax: (816) 504-2530

QUOTATION

Job: 0005629964

Page: 3

SHIP TO:

SHARON CLAY JACKSON COUNTY SORE 1315 LOCUST - 2ND FLOOR KANSAS CITY, MO 64106 816 881-4491

C	UOTE NO	DATE	CUSTO	MER PO NO	CUSTOMER NO	SAL	ESPERSON	
00	05629964	01/31/18			F000000032	Jo	hn Konon	
LINE	QUANTITY	CATALOG NO	/ VENDOR		DESCRIPTION		UNIT SELL	EXTENSION
0023	1	P1276FIX MAYLINE COME	PANY	12"W x 76"H	Fixed End Panel		92.40	92.40
0024	1	P2476FIX MAYLINE COME	PANY	24"W x 76"H	Fixed End Panel		124.52	124.52
0025	6	P2476S MAYLINE COME	PANY	24"W x 76"H Panel	S-Drive Mobile End		520.96	3125.76
0026	6	SH60MA MAYLINE COME	PANY	60" Shaft			83.60	501.60
0027	6	SH66MA MAYLINE COME	PANY	66" Shaft			83.60	501.60
0028	16	SK60MA MAYLINE COMP	PANY	60" Skirt			58.52	936.32
0029	16	SK66MA MAYLINE COMP	PANY	66" Skirt			62.04	992.64
0030	2	WCH12BLANK MAYLINE COMP		12" Blank Wh	eel Channel		29.48	58.96
0031	3	WCH12FIX MAYLINE COMP	'ANY	12" Fixed Wh	eel Channel		52.36	157.08
0032	14	WCH24BLANK MAYLINE COMP		24" Blank Wh	eel Channel		36.52	511.28
0033	3	WCH24FIX MAYLINE COMP		24" Fixed Wh	eel Channel		59.40	178.20
0034	18	WCH24M MAYLINE COMP		24" Mobile W	heel Channel		158.84	2859.12
0035	1	LABOR STAPLES BUS			DURING REG. BUSINE	ESS HOURS,	7070.00	7070.00

	DIALEDO DOD ADV FORM	ONION BABOR				
AC	CCEPTED BY		TITLE	Ī	DATE	-

STAPLESBusiness Advantage

1400 N. Cambridge Ave. Kansas City, MO 64120 Phone: (816) 504-2100 Fax: (816) 504-2530

QUOTATION

Job: 0005629964

Page: 4

SOLD TO: SHARON CLAY JACKSON COUNTY SORE 1315 LOCUST - 2ND FLOOR KANSAS CITY, MO 64106 816 881-4491 SHIP TO:

SHARON CLAY JACKSON COUNTY SORE 1315 LOCUST - 2ND FLOOR KANSAS CITY, MO 64106 816 881-4491

C	QUOTE NO	DATE	CUSTOM	ER PO NO	CUSTOMER NO	SAL	ESPERSON	
00	05629964	01/31/18			F000000032	Jo	hn Konon	
LINE	QUANTITY	CATALOG NO	/ VENDOR		DESCRIPTION		UNIT SELL	EXTENSION
							Freight Instaltn Total	Actual Actual 35565.72
					Z.			
						c		

ACCEPTED BY	TITLE	DATE

IN THE COUNTY LEGISLATURE OF JACKSON COUNTY, MISSOURI

AN ORDINANCE amending the zoning districts established pursuant to the Unified Development Code by rezoning a certain 4.54 <u>+</u> acre tract from District AG (Agricultural) to District GBp (General Business Planned).

ORDINANCE NO. 5083, March 5, 2018

BE IT ORDAINED by the County Legislature of Jackson County, Missouri as follows:

<u>Section 1</u>. The Zoning Order of Jackson County, Missouri, and the official maps which are a part thereof, are amended by changing the boundaries of the "AG" (Agricultural) District and the "GBp" (General Business Planned) District, so that there will be transferred from District AG to District GBp a tract of land described as follows:

Description: The 4.54 ± acres are part of the West Half of the Northwest Quarter of the Southeast Quarter of Section 27, Township 48, Range 30, Except that part lying North of Colbern Road, Jackson County, Missouri, and Except the following described property: The South 10 acres of the West Half of the Northwest Quarter of the Southeast Quarter of Section 27, Township 48, Range 30, Jackson County, Missouri, more particularly described of follows: Beginning at the Southwest corner of the Northwest Quarter of the Southeast Quarter of said Section 27; thence North 01 degrees, 59 minutes, 21 Seconds East, along the West line of the Northwest Quarter of the Southeast Quarter, a distance of 658.42 feet; thence South 88 degrees, 36 minutes, 25 seconds East, a distance of 661.32 feet to the east line of the West Half of the Northwest Quarter of the Southeast Quarter of Section 27; thence South 01 degrees, 56 minutes, 14 seconds West, along the East line of the West Half of the Northwest Quarter of the Southeast Quarter of Section 27, a distance of 658.41 to the South line the Northwest Quarter of the Southeast Quarter of said Section 27; thence North 88 degrees, 36 minutes, 25 seconds West, along the South line of the Northwest Quarter of the Southeast Quarter of said Section 27, a distance of 661.92 feet to the point of beginning. Except those parts taken or used for roadway purposes.

Section 2. The Legislature, pursuant to the application of Ed Lipowicz on behalf of QCC Development, LLC (RP-2018-558), requesting the amendment embodied in this Ordinance and with notice that the Jackson County Plan Commission voted 5 to 0 to recommend <u>APPROVAL</u> of this application after a public hearing on February 15, 2018, does adopt this Ordinance pursuant to the Jackson County Charter authorizing the Legislature to exercise legislative power pertaining to planning and zoning.

County Executive. APPROVED AS TO FORM: I hereby certify that the attached Ordinance, Ordinance No. 5083 introduced on March 5, 2018, was duly passed on _______, 2018 by the Jackson County Legislature. The votes thereon were as follows: Yeas _____ Nays _____ Absent _____ Abstaining This Ordinance is hereby transmitted to the County Executive for his signature. Mary Jo Spino, Clerk of Legislature Date I hereby approve the attached Ordinance No.5083. Frank White, County Executive Date

Effective Date: This Ordinance shall be effective immediately upon its signature by the

REQUEST FOR LEGISLATIVE ACTION

Completed by County Counselor's Office:

Res/Ord No.: 5083

Sponsor(s): None

Date: March 5, 2018

SUBJECT	A-di- D		
	Action Requested Resolution		
	☐ Resolution ☐ ☐ Ordinance		
	Ordinance		
	Project/Title: QCC Development, LLC - Ed Lipowicz -	RP-2018-558	
BUDGET	Transport times were private private the province	R1 -2016-336	
INFORMATION	Amount authorized by this legislation this fiscal year:	\$	
To be completed	Amount previously authorized this fiscal year:	\$	
By Requesting	Total amount authorized after this legislative action:	\$	
Department and	Amount budgeted for this item * (including	\$	
Finance	transfers):		
	Source of funding (name of fund) and account code	FROM ACCT	
	number; FROM / TO		
		TO ACCT	
	* If account includes additional funds for other expenses, total budgete	d in the appoint in C	
	in account monaces additional funds for other expenses, total budgete	u in the account is: 5	
	OTHER FINANCIAL INFORMATION:		
	No budget impact (no fiscal note required)		
	Term and Supply Contract (funds approved in the an	nual budget); estimated value	e and use of contract:
	Department: Estimated Use: \$		
1000	Price Very Product (if and lock)		
	Prior Year Budget (if applicable): Prior Year Actual Amount Spent (if applicable):		
PRIOR	Prior ordinances and (date):		
LEGISLATION	Prior resolutions and (date):		
CONTACT	(445)		
INFORMATION	RLA drafted by Randy Diehl, Administrator, Devel	onment Division 991 457	7
REQUEST	Requesting a change of zoning from District AG (A		
SUMMARY	(General Business Planned), for a warehouse and st	grace for construction can	is to District GBp
	are located In Section 27, Township 48, Range 30, 1	ackson County Missouri	oke 21711 E. Calbania
	Road, and specifically described on Attachment to I	of A 1	aka 31/11 E. Colbern
	The Jackson County Plan Commission on February	v 15 2018 held a mublic he	poring and accepted
	testimony pertaining to the request. This request for	a change in zoning is con	gistomt with the intent
	and purpose of the County Plan and complies with t	he Unified Development	Sistent with the intent
	The Jackson County Plan Commission voted 5 to 0	to recommend A DDD OV A	L to the Country
	Legislature.	to recommend AFFROVA	L to the County
CLEARANCE	20 Biominio.	-	
	Tax Clearance Completed (Purchasing & Departmen	n	
	Business License Verified (Purchasing & Departmen	t)	
	Chapter 6 Compliance - Affirmative Action/Prevailing	g Wage (County Auditor's C	Office)
ATTACHMENTS	See Attachment to RLA-2		- Canada
REVIEW	Department Director:	2 ·	Date:
	Brian D. Gaddie, P.E. Director of Public Works	mey -	Date: 27.18
	Finance (Budget Approval):		Date:
	If applicable		
	Division Manager:		Date:
	County Counselor's Office:		Date:

Fiscal	Information (to be verified by B	udget Office in Finance Depart	<u>cment)</u>			
	This expenditure was included in the annual budget.					
	Funds for this were encumbered from the Fund in					
	There is a balance otherwise unencum is chargeable and there is a cash balan payment is to be made each sufficient	nce otherwise unencumbered in the tre	easury to the credit of the fund from which			
	Funds sufficient for this expenditure	will be/were appropriated by Ordinan	ce #			
	Funds sufficient for this appropriation	n are available from the source indicate	ted below.			
	Account Number:	Account Title:	Amount Not to Exceed:			
	This award is made on a need basis and does not obligate Jackson County to pay any specific amount. The availability of funds for specific purchases will, of necessity, be determined as each using agency places its order.					
\boxtimes	This legislative action does not impact the County financially and does not require Finance/Budget approval.					

PR-2018-558

ATTACHMENT TO RLA 1:

Description: part of the West Half of the Northwest Quarter of the Southeast Quarter of Section 27, Township 48, Range 30, Except that part lying North of Colbern Road, Jackson County, Missouri, and Except the following described property: The South 10 acres of the West Half of the Northwest Quarter of the Southeast Quarter of Section 27, Township 48, Range 30, Jackson County, Missouri, more particularly described of follows: Beginning at the Southwest corner of the Northwest Quarter of the Southeast Quarter of said Section 27; thence North 01 degrees, 59 minutes, 21 Seconds East, along the West line of the Northwest Quarter of the Southeast Quarter, a distance of 658.42 feet; thence South 88 degrees, 36 minutes, 25 seconds East, a distance of 661.32 feet to the east line of the West Half of the Northwest Quarter of the Southeast Quarter of Section 27; thence South 01 degrees, 56 minutes, 14 seconds West, along the East line of the West Half of the Northwest Quarter of the Southeast Quarter of Section 27, a distance of 658.41 to the South line the Northwest Quarter of the Southeast Quarter of said Section 27; thence North 88 degrees, 36 minutes, 25 seconds West, along the South line of the Northwest Quarter of the Southeast Quarter of said Section 27, a distance of 661.92 feet to the point of beginning. Except those parts taken or used for roadway purposes.

ATTACHMENT TO RLA-2:

Attachments

Plan Commission Public Hearing Summary from February 15, 2018
Location Map
Staff Report
Affidavit of Publication in Independence Examiner
Names/Addresses of Surrounding Property Owners
Copy of letter to said property owners
Map showing current zoning district in area
County Code Chapter 240 – Unified Development Code
County Master Plan – "Strategy for the Future"
Application
Pictures of Property
Site Plan

Randy Diehl gave the staff report:

RE: RP-2018-558

Applicant: QCC Development, LLC, Ed Lipowicz

Location: 31711 E. Colbern Road

Area: 4.54 ± acres in Section 27, Township 48, Range 30

Request: Change of zoning from District AG (Agricultural) to District GBp (General

Business-Planned)

Purpose: Applicant is requesting the change in zoning for a warehouse and storage

for construction equipment.

Current Land Use and Zoning in the Area:

The zoning in the area is a mix of Agricultural, Residential, General and Local Business. Land use ranges from single family residences within the Agricultural and Residential Estates and Residential Ranchette Zoning districts.

The County adopted zoning in 1943. At the intersection of Buckner Tarsney and Colbern Roads, two areas of Local Business where designated on the zoning map. The southwest corner had a 200' by 350' (1.6 acres) area, and the southeast corner was a 200' by 200' (1.00 acres) area.

In 1979, 16 acres at the Northeast corner of the intersection were rezoned to General Business (Ord. 691). According to the minutes, there were no definite plans for the change. The owners were entertaining on putting in a small shopping center on the property. Citadel Electric Group is operating their business from this location.

In May 1998, 0.73 acres within the Local Business on the west side of the road were rezoned to District GB (Ord. 2805) for used car sales. This location has been used as a store, a restaurant and used auto sales in the past. Presently it is a BBQ restaurant.

3.25 acres at the northwest corner of Buckner Tarsney & Colbern Road were rezoned to General Business. This was in conjunction with the residential zoning that for the Crosstrail Estates subdivision. At this time, there has been no development on this tract.

The applicant is proposing a 12,000 square foot warehouse for the storage of the vehicles and equipment for their construction business.

Staff is recommending the Planned Zoning designation. This would limit the use of the building to the storage of construction equipment and office space. Open storage is prohibited. Any change of the use of the property would require a change of zoning to be granted or an amendment to the Planned Development.

The parking lot is to be hard surfaced with a storm water detention area. There is sufficient room for a waste water system. Entry to the property will be relocated further east across from Citadel's entrance.

County Plan:

The County Plan Development Diagram illustrates this area within the Suburban Development Tier (SDT).

Both Buckner Tarsney and Colbern Roads are classified as Minor Arterial roads. Commercial development is required to be along Collector or Arterial level roads.

District GBp (General Business-Planned) is appropriate for the Suburban Development Tier.

Recommendation:

This request for rezoning is consistent with the intent and purpose of the County Plan.

Staff recommends APPROVAL of RP-2018-558.

Respectfully submitted,

Jackson County Public Works Development Division Randy Diehl, Administrator

Mr. Antey: Are there any questions for staff?

Mr. Tarpley: So there are three General Business zonings in the area?

Mr. Diehl: Yes

Mr. Crawford: The aerial shows a road right of way.

Mr. Diehl: The County purchased right of way for the realignment of Colbern Road about 15 years ago.

Mr. Antey: Is the applicant here?

Ed Lipowicz: 9707 S. Corn Road, Lone Jack, MO 64070

Mr. Antey: Do you have anything to add to the report?

Mr. Lipowicz: I plan to be minimally evasive regarding visual or traffic coming and going. I'm doing the same as Citadel Electric is.

Mr. Antey: What type of work?

Mr. Lipowicz: Concrete flat work.

Mr. Antey: With the fact that everything is to be stored inside, are you good with that?

Mr. Lipowicz: Yes. That's why we are proposing a building of this size.

Mr. Tarpley: Do you have a pumper truck?

Mr. Lipowicz: Just one tons and trailers.

Mr. Antey: Are there any other questions for the applicant?

There were none

Mr. Antey: Is there anyone else who is in favor of this application?

There were none

Mr. Antey: Is there anyone who is opposed or has questions regarding this application?

Michael Roberts: 31909 E. Colbern Road, Oak Grove, MO 64075. I'm to the east of the property. I've been out there for three years now. I'm curious to how many employees, are background checks preformed on these employees. Have much traffic will it add? I can see mounds of gravel and rebar. What time will people be getting out there? So basically, number of employees, number of trucks, hours of operation, things of that nature.

Christopher Sears: 31801 E. Colbern Road, Oak Grove, MO 64075. I didn't get to hear the size of the building.

Mr. Antey: 12,000 square foot building.

Mr. Sears: What is that next to the trees?

Mr. Diehl: That is a future building site. If there is a need for it in the future, it is part of the Planned development.

Mr. Sears: My concern is how many trucks, what type material is going to be outside the building. I'm also concerned about my property value.

Mr. Tarpley: What's on the (subject) property now?

Mr. Sears: It's vacant.

Mr. Diehl: In the General Business district, open storage in prohibited. No even within a fenced off area.

Mr. Terry Noland: 31900 E. Colbern Road, Oak Grove, MO 64075. One of my concerns, is the location of the intersection. I was around when they bought the property. If you go back and look, you'll see is that is a dangerous intersection. That's why they bought the property. You bring concrete trucks, and other vehicles, and starting and stopping at the intersection, it will not decrease that opportunity for accidents. That is a concern. Another thing, the increase traffic flow on that road. The environment, there are deer on that property. It will take away from the aesthetics of the area. The electrical business

has pickup trucks. They take their materials to the site, no loud noises, no coming and going at odd hours. That won't be the case in this scenario.

Will there be any toxic materials stored. Is there going to be gasoline storage to have their vehicles come and go. That won't be safe.

Mr. Antey recalled the applicant to respond to the concerns.

Mr. Lipowicz: As stated there will not be any open storage. Relating back to Citadel. He's got retaining wall and a few semi-trailers. He has multiple vehicles that are visible. If the 12,000 square foot building isn't big enough, we have an area reserved for an additional building.

As for start times, we start at 7:00 am and finish up a day anywhere from 2:00 to 5:00 pm, depending on weather conditions.

In terms of the intersection, since we are already operating in the area already, there isn't going to be any increase in traffic.

We have smaller one ton trucks. We have two dump trucks. We have do not stock pile materials on site. We show up, get what we need out of the shop, leave. Perhaps come back to get something. When days done, put it up, shut the door and go home.

I live in the neighborhood as well. The plan is to build a berm around the property, both for security and aesthetics, as well. With a 8 to 10 feet berm, this should lower the impact of sound for the adjacent properties. I see deer in your yard as well. They go wherever they want.

I plan on doing most of the construction with my own crew, with the exception of putting up the building.

Again, with the traffic impact, we are not increasing that.

We'll have hard surfaced areas, with the drainage designed to drain to the south. When KC&L, who owns the property to the south of this, ever puts in a sub-station, there will be more in the air, so to speak, then what I will have.

I have six employees. We do screen them at hiring. We plan on having a 500 gallon tank for fuel. The other equipment we have is a bobcat, a skid steer, and Georgia buggies.

(at this point the recorder quit working) Mr. Lipowicz was finishing up his testimony answering the concerns of the surrounding property owners.

Mr. Tarpley moved to take under advisement. Mr. Crawford seconded.

Mr. Crawford moved to approve. Mr. Gibler seconded.

Mr. Tarpley Approve
Mr. Gibler Approve
Mr. Crawford Approve
Ms. Querry Approve
Chairman Antey Approve

Motion Carried 5 – 0.

STAFF REPORT

PLAN COMMISSION January 18, 2018

RE: RP-2018-558

Applicant:

QCC Development, LLC, Ed Lipowicz

Location:

31711 E. Colbern Road

Area:

4.54 ± acres in Section 27, Township 48, Range 30

Request:

Change of zoning from District AG (Agricultural) to District GBp (General

Business-Planned)

Purpose:

Applicant is requesting the change in zoning for a warehouse and storage

for construction equipment.

Current Land Use and Zoning in the Area:

The zoning in the area is a mix of Agricultural, Residential, General and Local Business. Land use ranges from single family residences within the Agricultural and Residential Estates and Residential Ranchette Zoning districts.

The County adopted zoning in 1943. At the intersection of Buckner Tarsney and Colbern Roads, two areas of Local Business where designated on the zoning map. The southwest corner had a 200' by 350' (1.6 acres) area, and the southeast corner was a 200' by 200' (1.00 acres) area.

In 1979, 16 acres at the Northeast corner of the intersection were rezoned to General Business (Ord. 691). According to the minutes, there were no definite plans for the change. The owners were entertaining on putting in a small shopping center on the property. Citadel Electric Group is operating their business from this location.

In May 1998, 0.73 acres within the Local Business on the west side of the road were rezoned to District GB (Ord. 2805) for used car sales. This location has been used as a store, a restaurant and used auto sales in the past. Presently it is a BBQ restaurant.

3.25 acres at the northwest corner of Buckner Tarsney & Colbern Road were rezoned to General Business. This was in conjunction with the residential zoning that for the Crosstrail Estates subdivision. At this time, there has been no development on this tract.

The applicant is proposing a 12,000 square foot warehouse for the storage of the vehicles and equipment for their construction business.

Staff is recommending the Planned Zoning designation. This would limit the use of the building to the storage of construction equipment and office space. Open storage is prohibited. Any change of the use of the property would require a change of zoning to be granted or an amendment to the Planned Development.

The parking lot is to be hard surfaced with a storm water detention area. There is sufficient room for a waste water system. Entry to the property will be relocated further east across from Citadel's entrance.

County Plan:

The County Plan Development Diagram illustrates this area within the Suburban Development Tier (SDT).

Both Buckner Tarsney and Colbern Roads are classified as Minor Arterial roads. Commercial development is required to be along Collector or Arterial level roads.

District GBp (General Business-Planned) is appropriate for the Suburban Development Tier.

Recommendation:

This request for rezoning is consistent with the intent and purpose of the County Plan.

Staff recommends APPROVAL of RP-2018-558.

Respectfully submitted,

Jackson County Public Works Development Division Randy Diehl, Administrator





JACKSON COUNTY **Public Works Department**

Jackson County Technology Center 303 West Walnut Street Independence, Missouri 64050 jacksongov.org

(816) 881-4530 Fax: (816) 881-4448

January 3, 2018

RE:

Public Hearing: RP-2018-558 QCC Development, LLC

Dear Property Owner:

You are hereby invited to participate in a public hearing to be held by the Jackson County Plan Commission on a request by QCC Development, LLC for change of zoning from District AG (Agricultural) and District LB (Local Business) on 4.54 ± acres to District GBp (General Business-Planned). The purpose is for a warehouse and storage for construction equipment. The 4.54 ± acres are located In Section 27, Township 48, Range 30, Jackson County, Missouri, at the 31711 E. Colbern Road.

Please note that this request for a change of zoning affects only the property mentioned above. Adjacent properties will not be affected by the change of zoning. Taxes are based on the land use of a property not the zoning.

You are being notified pursuant to 24003.5 Chapter 240 (Unified Development Code) of the Jackson County Code, as being an adjacent property within 300' of the subject property.

The public hearing on this matter will be held by the Plan Commission on Thursday, January 18, 2018 at 8:30 a.m. in the Large Conference Room, 2nd Floor, Historic Truman Courthouse, 112 W. Lexington, Independence, MO.

If you know of any interested party who may not have received a copy of this letter, it would be appreciated if you would inform them of the time and place of the hearing.

If you have any questions concerning this matter, please contact the Development Division at 881-4649.

Sincerely,

Jackson County Public Works Development Division

Randy Diehl, Administrator

Plan Commission January 18, 2018 RP-2018-558 Property Owners Within 300 feet

parcel	owner	address	city	state	zip
55-400-04-03-02-0-00-000	AQUILA INC	PO BOX 418679	KANSAS CITY	Θ	64141-9679
55-400-03-13-00-0-00-000	CROPP ROBERT C & VICTORIA R	9520 S BUCKNER TARSNEY RD	GRAIN VALLEY	ΘW	64029
55-400-04-17-00-0-00-000	EDWARDS CHRISTOPHER L & ROBERTS MIKE	31909 E COLBERN RD	OAK GROVE	ΘW	64075
55-400-03-08-00-0-00-000	GUNTER ANTHONY A	9612 S BUCKNER TARSNEY RD	GRAIN VALLEY	MO	64029
55-400-03-01-00-0-00-000	MARKHAM THEODORE R & BONNIE A	PO BOX 623	GRAIN VALLEY	ΘW	64029
55-400-04-01-01-0-00-000	NOLAND TERRY D & TANYA D	31900 E COLBERN RD	OAK GROVE	Θ	64076
55-400-04-13-00-0-00-000	SEARS CHRISTOPHER L	31801 E COLBERN RD	OAK GROVE	οW	64075
55-400-03-15-00-0-00-000	SNEDEGER DAVID M & MARY C	9604 S BUCKNER TARSNEY RD	GRAIN VALLEY	Θ	64029
55-400-04-02-02-0-00-000	TRIO SYSTEMS INC	31710 E COLBURN RD	OAK GROVE	Θ	64075
55-400-04-02-01-0-00-000	TRIO SYSTEMS INC	31710 E COLBERN RD	OAK GROVE	MO	64075-7284
55-400-03-14-00-0-00-000	WILLIAMS VINCENT G & BRENDA K	9524 S BUCKNER TARSNEY RD	GRAIN VALLEY	MO	64029
55-400-04-03-01-0-00-000	MCBRIDE STEPHEN & TERESA	32912 E COLBERN RD	OAK GROVE	MO	64075

JACKSON COUNTY, MISSOURI PLANNED DEVELOPMENT ZONING APPLICATION

APPLICANT INFORMATION:

- 1. Application must be filed with the Jackson County Planning and Development Division, 303 W. Walnut, Independence, Missouri 64050 by the date on the Plan Commission Calendar.
- 2. Application must be typed or printed in a legible manner.

TO BE COMPLETED BY OFFICE PERSONNEL ONLY:

- 3. All applicable sections must be completed. If you need more space to provide information, please use separate 8 1/2"x11" paper, reference the application number and attach it to the application. Incomplete applications will not be accepted and will be returned to the applicant.
- 4. Attach application for subdivision approval, consistent with the requirements of UDC Section 24003.10, as may be required.
- 5. Provide <u>Site Development Plan and supporting documentation</u> as provided in UDC Section 24003.18 paragraph e (See Item 14).
- 6. A <u>signed statement</u> by applicant that applicant understands and agrees that rezoning granted under this section may be revoked should actual use of the property deviate materially <u>if</u> planned development is granted.
- 7. The filing fee (non-refundable) must accompany application.
 (Check payable to Manager of Finance)
 \$350.00 Change of Zoning to Residential / Planned Development
 \$500.00 Change of Zoning to Commercial or Industrial / Planned Development

Rezoni	ng Case	Number RP-	2018 - SS8			
		-7-17	Date of hearing	1-18-18		
Date ac	lvertised_	1-3-17	Date property own	er's notified	1-3-17	
Date si	gns poste	d 1-3-17				
Hearin	gs:	Heard by PC	Date	Dec	ision	
		Heard by	Date	Dec	ision	
		Heard by	Date	Dec	ision	
1.	Data o		Edmund 1 7 South C	on Rd 1	cz, Q.C.C. Developm one Jack, NO 6	
	b.	Owner(s) Name:	12 E. Colbe	era Rd. O	McBride ak Grove, MO 640	75

	Agent(s) Name:
	Address:
	Phone:
d.	Applicant's interest in Property: Under contract for purchase then development
Gene	ral Location (Road Name) 31711 East Colbern Rd
	(Southeast corner of Buckmer Tarsney and Colbern Ro
Presen	t Zoning LB+AG Requested Zoning GBP
ARE	A (sq. ft. / acres) 4.54 acres 197, 842.55 99 ft
Lossi	Description of Description (Write Delevery Act 1.10)
Lega	Description of Property: (Write Below or Attached 9)
	$MM \cdot A_{n}A_{n}$
_	Attached
_	Attached
_	Attached
Prese	
	nt Use of Property: Vacant Land
Propo	
Propo Propo What	nt Use of Property: Vacant Land sed Use of Property: Warchouse / Storage Commencing 5/1/18, Completed by 8/
Propo Propo What	nt Use of Property: Vacant Land sed Use of Property: Warchouse / Storage Commencing 5/1/18, Completed by 8/ sed Time Schedule for Development: effect will your proposed development have on the surrounding properties?
Propo Propo What	nt Use of Property: Vacant Land sed Use of Property: Warchouse / Storage Commencing 5/1/18, Completed by 8/1 sed Time Schedule for Development: effect will your proposed development have on the surrounding properties? Minimal effect.
Propo Propo What	nt Use of Property: Vacant Land sed Use of Property: Warchouse / Storage Commencing 5/1/18, Completed by 8/ sed Time Schedule for Development: effect will your proposed development have on the surrounding properties?

dev	elopment will have on same:
a.	Water District # 13, Meter currently on property, Minimal wat
b.	Sewage disposal Will construct on-site self contained waste water system
c.	Electricity KCP+L currently on site, will upgrade to appropriate service
d.	Fire and Police protection Love Jack Fire, Hydrant on site and secondary
	Fire and Police protection Love Inck Fire, Hydrant on site and secondary hydrant 325 away on neighborhy tract
Des	cribe existing road width and condition: Colbern Rd. 2 lane road, well maintain
	at effect will proposed development have on existing road and traffic conditions? <u>Ingress</u> and gress traffic will be minimal.
Are	any state, federal, or other public agencies approvals or permits required for the proposed
deve	elopment?If so, describe giving dates of application and status (include permit
	bers and copies of same, if issued):
PLA	NNED ZONING APPLICATION SHALL INCLUDE SITE DEVELOPMENT PLAN:
	ANNED ZONING APPLICATION SHALL INCLUDE SITE DEVELOPMENT PLAN: accurate, legible site plan, drawn to scale and containing the following information:
	577
An a	accurate, legible site plan, drawn to scale and containing the following information:
An a	the legal description of subject property; the limits, dimensions, and square footage/acreage of property and the development of
An aa. b.	the legal description of subject property; the limits, dimensions, and square footage/acreage of property and the development of property adjacent to the area within three hundred (300) feet;
An aa. b. c.	the legal description of subject property; the limits, dimensions, and square footage/acreage of property and the development of property adjacent to the area within three hundred (300) feet; the topography in intervals no greater than ten (10) feet; general location and width of all proposed streets and public rights-of-way, such as
An a a. b. c. d.	the legal description of subject property; the limits, dimensions, and square footage/acreage of property and the development of property adjacent to the area within three hundred (300) feet; the topography in intervals no greater than ten (10) feet; general location and width of all proposed streets and public rights-of-way, such as pedestrian ways and easements. entrances and exits from streets or indication of the criteria for entrance and exit


- h. location and amount of parking or loading, or indication of the proposed parking and loading ratio and the location criteria;
- i. location, type, and size of signs, or indication of the criteria for location, type and size of signs.


Verification: I (We) hereby certify that all of the foregoing statements contained in any papers and/or plans submitted herewith are true to the best of my (our) knowledge and belief.


Signature	01	Date	
Property Owner(s)	Sty Limisie	<u>∮</u> <u>-</u> _	10/31/17
	Jeresa Mysrote	-	10/31/17
	1/1. 1/1		
Applicant(s):	Short ! Say	-	10 /31/17
	Q. C. C. Vorelyment	LC	
Contract Purchaser(s	s):		
		-	
ž.	2		
STATE OF MUSS			
COUNTY OF Jac	kson		
7.84			1015
	day of October		
and the second s	public, personally appeared Ster		
Teresa mct	Bride, and Edmi	ind li	powicz II
known to me to be	the person(s) whose names(s) is	are subscribe	d to the within instrument and
acknowledged that he/	she/they executed the same for the	purposes therei	n contained.
In witness whereof, Jh	nereunto set my hand and official se	al.	
Notary Public	line 1 Bak	Commission Ex	pires 8 29 2020
SANYPU	ELAINE N. BANKS My Commission Expires		
- NOTARY	A A 60 6000		


Jackson County Commission #12566362


Zoning Map 1943



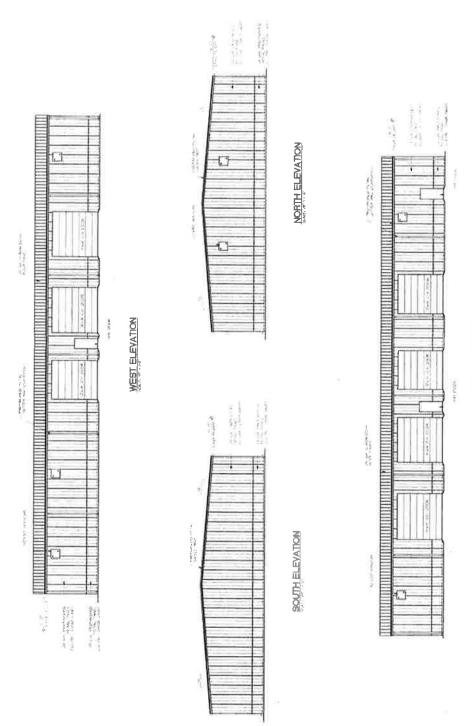













EAST B. EVATION



3	#591810A3	PROPOSED BUILDING	368536	C
A100	3417719	OCC DEVELOPMENT, LLC 9771 E COLBIEN HOAD JACKSON COUNTY, MISSOURI		TANKER OF THE PROPERTY OF THE





[NGPENIT, DESCRIPTION].

Extra a report and great or compared for the presence of the presence

SITE PLAN

TOPUGGMOLIFY - MOTION:

TOPUGGMOLIFY - MOTION: That is a transfer of the motion of the



LONE JACK COMMUNITY FIRE PROTECTION DISTRICT

107 West Main Street Lone Jack, Missouri 64070

Office: 816-697-2018 Fax: 816-697-3730

Email: Jfollis@lonejackfire.org

Q.C.C. Development LLC Mr. Ed Lipowicz President 9707 S. Corn Road Lone Jack, MO 64070

Mr. Lipowicz,

11/25/2017

After reviewing the proposed plans for the steel building located at 31711 E. Colbern Road Oak Grove MO, I have found nothing required by the 2009 International Fire Code (IFC) that would deny your request for approval to proceed by the Lone Jack Fire Protection District as proposed in your approval documents presented on November 16th 2017.

The Lone Jack Fire Protection District has (1) one required item that must be complied with, in addition Jackson County Codes Official will also require this as well. The required item is:

1) The address must be located on the side of the building facing the street at the entrance (at a minimum). The code requires at LEAST 4" numbers, mounted. The numbers MUST BE in contrasting color than the exterior of the building for ease of location.

The Lone Jack F.P.D. does have a couple recommendations that are for your consideration only. These ARE NOT required, however could lessen the likelihood of a fatality or serious injury in the event of a fire or other catastrophic event. These recommendations are:

- 1) Due to the overall square footage of the building the recommendation is that the building be equipped with a monitored automatic sprinkler system, that would self-activate in the event of a fire. This system would help prevent a small fire from growing into a large devastating fire as the system would alert the Fire Department as soon as the system sensed smoke or the sprinkler head(s) activated.
- 2) Installation of a minimum of (6) six 2A10BC rated fire extinguishers, mounted with signs stating their location. These shall be spaced evenly to prevent no more than 75 walking feet to each extinguisher.
- 3) Installation of combination Exit and Emergency lights located above the "man doors" and inside the restroom. This will assist employees in the event of a loss of power and will assist persons to the nearest exits in the even of smoke filled or dark conditions.
- 4) Installation of a "Knox Box" device to hold entry keys for access of the Fire Department. (For additional information contact the Lone Jack F.P.D.)

If you have any question, or concerns pertaining to any of the above-mentioned items please do not hesitate to contact me at your earliest convenience.

Sincerely

John J Follis
Fire Marshal

File Jackson County Codes

IN THE COUNTY LEGISLATURE OF JACKSON COUNTY, MISSOURI

AN ORDINANCE amending the zoning districts established pursuant to the Unified Development Code by rezoning a certain 11.68 <u>+</u> acre tract from District AG (Agricultural) to District RE (Residential Estates) for a three-lot residential subdivision.

ORDINANCE NO. 5084, March 5, 2018

BE IT ORDAINED by the County Legislature of Jackson County, Missouri as follows:

<u>Section 1</u>. The Zoning Order of Jackson County, Missouri, and the official maps which are a part thereof, are amended by changing the boundaries of the "AG" (Agricultural) District and the "RE" (Residential Estates) District, so that there will be transferred from District AG to District RE, a tract of land described as follows:

Description: The 11.68 ± acres are approximately part of the North half of the Northeast Quarter of the Southwest Quarter of Section 09, Township 47, Range 30, Jackson County, Missouri, described as follows: Beginning at the Southeast corner of Lot 1, Hatfield Estate, a subdivision in Jackson County, Missouri; thence North 01 degrees, 53 minutes, 15 seconds East, along the East line of said Lot 1, 605.05 feet to the centerline of Easley Road; thence South 88 degrees, 51 minutes, 57 seconds East along said centerline, 854.53 feet; thence South 01 degrees, 44 minutes, 32 seconds West along the West line of a tract of land conveyed in document no. 2000i0052250, 585.05 feet to a point on the South line of the North half of the Northeast Quarter of the Southwest Quarter of said Section 09; thence South 89 degrees, 47 minutes, 57 seconds West along said line, 856.51 feet to the point of beginning. Containing 217,945.00 Square Feet or 5.00 Acres more or less.

Section 2. The Legislature, pursuant to the application of Leslie A Porter (RZ-2017-559), requesting the amendment embodied in this Ordinance and with notice that the Jackson County Plan Commission voted 5 to 0 to recommend <u>APPROVAL</u> of this application after a public hearing on February 15, 2018, does adopt this Ordinance pursuant to the Jackson County Charter authorizing the Legislature to exercise legislative power pertaining to planning and zoning.

County Executive. APPROVED AS TO FORM: County Counselor I hereby certify that the attached Ordinance, Ordinance No. 5084 introduced on March 5, 2018, was duly passed on , 2018 by the Jackson County Legislature. The votes thereon were as follows: Nays _____ Absent ____ Abstaining This Ordinance is hereby transmitted to the County Executive for his signature. Mary Jo Spino, Clerk of Legislature Date I hereby approve the attached Ordinance No.5084. Frank White, County Executive Date

Effective Date: This Ordinance shall be effective immediately upon its signature by the

REQUEST FOR LEGISLATIVE ACTION

Completed by County Counselor's Office:
Res/Ord No.: 5084
Sponsor(s): None

Date:

March 5, 2018

SUBJECT	Action Requested Resolution		
	Ordinance		
	Project/Title: Leslie A Porter - RZ-2017-559		
BUDGET	Project Title. Lesile A Porter - RZ-2017-339		
INFORMATION	Amount authorized by this legislation this fiscal year:	\$	
To be completed	Amount previously authorized this fiscal year:	\$	
By Requesting Department and	Total amount authorized after this legislative action:	\$	
Finance	Amount budgeted for this item * (including transfers):	\$	
	Source of funding (name of fund) and account code	FROM ACCT	
	number; FROM / TO	TROM NOCT	
		TO ACCT	
	* If account includes additional funds for other expenses, total budget	ed in the account is: \$	
	OTHER FINANCIAL INFORMATION:		
	No budget impact (no fiscal note required)		
	Term and Supply Contract (funds approved in the at Department: Estimated Use: \$	inual budget); estimated value	and use of contract:
	Prior Year Budget (if applicable):		
	Prior Year Actual Amount Spent (if applicable):		
PRIOR	Prior ordinances and (date):		
LEGISLATION CONTACT	Prior resolutions and (date):		
INFORMATION	RLA drafted by Randy Diehl, Administrator, Developm	ent Division, 881-4577	
REQUEST	Requesting a change of zoning from District AG (A		
SUMMARY	(Residential Estates). The purpose is for three single		
	located In Section 09, Township 47, Range 30, Jac		9901 E. Easley Road,
	and specifically described on Attachment to RLA-		
	The Jackson County Plan Commission on February testimony pertaining to the request. This request fo		
	and purpose of the County Plan and complies with	the Unified Development C	ode requirements
	The Jackson County Plan Commission voted 5 to 0	to recommend APPROVAL	to the County
	Legislature.	to recommend refrese vite	E to the County
CLEARANCE			
	Tax Clearance Completed (Purchasing & Department		
	Business License Verified (Purchasing & Department Chapter 6 Compliance A Simporting A sting / Properties		00>
ATTACHMENTS	Chapter 6 Compliance - Affirmative Action/Prevailing Wage (County Auditor's Office) See Attachment to RLA-2		
REVIEW	Department Director: Brian D. Gaddie, P.E. Director of Public Works	aur.	Date: 2.27.18
	Finance (Budget Approval):		Date:
	If applicable		
	Division Manager:		Date:
	County Counselor's Office:		Date:

Fiscal Information (to be verified by Budget Office in Finance Department)						
	This expenditure was included in the annual budget.					
	Funds for this were encumbered from the Fund in					
	There is a balance otherwise unencum is chargeable and there is a cash balan payment is to be made each sufficient	nce otherwise unencumbered in the tr	reasury to the credit of the fund from which			
	Funds sufficient for this expenditure	will be/were appropriated by Ordinan	ace #			
	Funds sufficient for this appropriation	n are available from the source indica	ted below.			
Account Number: Account Title: Amount Not to Exceed:						
	This award is made on a need basis and does not obligate Jackson County to pay any specific amount. The availability of funds for specific purchases will, of necessity, be determined as each using agency places its order.					
\boxtimes	This legislative action does not impact the County financially and does not require Finance/Budget approval.					

ATTACHMENT TO RLA-2:

<u>Attachments</u>

Plan Commission Public Hearing Summary from January 18, 2018
Location Map
Staff Report
Affidavit of Publication in Independence Examiner
Names/Addresses of Surrounding Property Owners
Copy of letter to said property owners
Map showing current zoning district in area
County Code Chapter 240 – Unified Development Code
County Master Plan – "Strategy for the Future"
Application
Pictures of Property
Preliminary Plat

STAFF REPORT

PLAN COMMISSION January 18, 2018

RE: RZ-2018-559

Applicant:

Leslie Porter

Location:

29901 E. Easley Road

Area:

11.68 ± acres in Section 09, Township 47, Range 30

Request:

Change of zoning from District AG (Agricultural) to District RE

(Residential Estates)

Purpose:

Applicant is requesting the change in zoning for three single family

residential lots.

Current Land Use and Zoning in the Area:

The zoning in the immediate area is Agricultural and RE (Residential Estates). The majority of the land use is single family residences. There are six residential zonings with subdivision plats, created after the implementation of the Unified Development Code.

The applicant owns approximately $11.68 \pm$ acres and is wanting to plat them into a three lot subdivision for single family homes.

Plan:

The County Plan Development Diagram illustrates this area within the Urban Development Tier (UDT).

Residential Estates is appropriate for the UDT.

Recommendation:

This request for rezoning is consistent with the intent and purpose of the County Plan.

Staff recommends APPROVAL of RZ-2018-559.

Respectfully submitted,

Jackson County Public Works Development Division Randy Diehl, Administrator

Mr. Antey: Are there any questions for Randy?

There were none

Mr. Antey: Is the applicant here?

Leslie Porter, 1606 W Short, Independence, MO 64050

Mr. Antey: Do you have anything to add to the report?

Ms. Porter: Not really. We are going to sell off the two smaller lots and keep the larger one for ourselves to eventually build a new home for ourselves.

Mr. Antey: Is there anyone else who is in favor of this application?

Mr. Antey: Is there anyone who is opposed or has questions regarding this application?

Motion to take under advisement.

Discussion under advisement

Mr. Tarpley Approve
Mr. Gibler Approve
Mr. Crawford Approve
Ms. Querry Approve
Chairman Antey Approve

Motion Carried 5 - 0.

STAFF REPORT

PLAN COMMISSION January 18, 2018

RE: RZ-2018-559

Applicant:

Leslie Porter

Location:

29901 E. Easley Road

Area:

11.68 ± acres in Section 09, Township 47, Range 30

Request:

Change of zoning from District AG (Agricultural) to District RE

(Residential Estates)

Purpose:

Applicant is requesting the change in zoning for three single family

residential lots.

Current Land Use and Zoning in the Area:

The zoning in the immediate area is Agricultural and RE (Residential Estates). The majority of the land use is single family residences. There are six residential zonings with subdivision plats, created after the implementation of the Unified Development Code.

The applicant owns approximately 11.68 ± acres and is wanting to plat them into a three lot subdivision for single family homes.

Plan:

The County Plan Development Diagram illustrates this area within the Urban Development Tier (UDT).

Residential Estates is appropriate for the UDT.

Recommendation:

This request for rezoning is consistent with the intent and purpose of the County Plan.

Staff recommends APPROVAL of RZ-2018-559.

Respectfully submitted,

Jackson County Public Works Development Division Randy Diehl, Administrator





JACKSON COUNTY Public Works Department

Jackson County Technology Center 303 West Walnut Street Independence, Missouri 64050 jacksongov.org

(816) 881-4530 Fax: (816) 881-4448

January 3, 2018

RE:

Public Hearing: RZ-2018-559

Leslie A Porter

Dear Property Owner:

You are hereby invited to participate in a public hearing to be held by the Jackson County Plan Commission on a request by Leslie A Porter for a change of zoning from District AG (Agricultural) on 11.68 ± acres to District RE (Residential Estates). The purpose is for three single family residential lots. The 11.68 ± acres are located in Section 09, Township 47, Range 30, Jackson County, Missouri, at the 29901 E. Easley Road.

Please note that this request for a change of zoning affects only the property mentioned above. Adjacent properties will not be affected by the change of zoning. Taxes are based on the land use of a property not the zoning.

You are being notified pursuant to 24003.5 Chapter 240 (Unified Development Code) of the Jackson County Code, as being an adjacent property within 185' of the subject property.

The public hearing on this matter will be held by the Plan Commission on Thursday, January 18, 2018 at 8:30 a.m. in the Large Conference Room, 2nd Floor, Historic Truman Courthouse, 112 W. Lexington, Independence, MO.

If you know of any interested party who may not have received a copy of this letter, it would be appreciated if you would inform them of the time and place of the hearing.

If you have any questions concerning this matter, please contact the Development Division at 881-4649.

Sincerely,

Jackson County Public Works **Development Division**

Randy Diehl, Administrator

Plan Commission January 17, 2018 RZ-2017-559 Property Owners Within 185 feet

parcel_number	owner *	owneraddress	ownercity	ownerstate	ownerzipcode
59-600-04-11-00-0-000	CAMPBELL CHARLES E-TRUSTEE	11400 S BUCKNER TARSNEY RD	GRAIN VALLEY	MO	64029
59-600-02-26-00-0-00-000	DUGAN ALAN L & LINDA L	27800 E WYATT RD	BLUE SPRINGS	MO	64014
29-600-03-36-00-0-00-00	HATFIELD MEGAN & JEFFREY	29601 E EASLEY RD	LEES SUMMIT	MO	64086-9113
59-600-02-10-00-0-00-000	SLAUGHTER FRANK JR & BRENDA J	IR & BRENDA J 29604 E EASLEY RD	LEES SUMMIT	MO	64086
59-600-02-25-00-0-00-000	TERRELL TASHA & RYAN	501 NE GREEN ST	LEES SUMMIT	MO	64063
59-600-01-22-00-0-000	THE WINDMILL GROUP INC	29604 E EASLEY RD	LEES SUMMIT	MO	64086
59-600-04-07-02-0-000	WHENHAM ROBERT D-TR	30003 E EASLEY RD	LEES SUMMIT	MO	64086
59-600-03-13-01-0-00-000	PORTER LESLIE A	1606 W SHORT AVE	INDEPENDENCE	MO	64050

JACKSON COUNTY, MISSOURI APPLICATION FOR CHANGE OF ZONING

APPLICANT INFORMATION:

- 1. Application must be filed with the Jackson County Planning and Development Division, 303 W. Walnut, Independence, Missouri 64050 by the date on the Plan Commission Calendar.
- 2. Application must be typed or printed in a legible manner.
- 3. All applicable sections must be completed. If you need more space to provide information, please use separate 8 1/2"x11" paper, reference the application number and attach it to the application. Incomplete applications will not be accepted and will be returned to the applicant.
- 4. Attach application for subdivision approval, consistent with the requirements of UDC Section 24003.10, as may be required.
- The filing fee (non-refundable) must accompany application.
 (Check payable to: Manager of Finance)
 \$350.00 Change of Zoning to Residential
 \$500.00 Change of Zoning to Commercial or Industrial

то ве со	MPLETED BY OFFICE P	ERSONNEL ONLY	:			
Rezoning Case Number RZ- 2018 - SS9						
Date filed 12-13-17 Date of hearing 1-18-18						
Date advertised 1-3-18 Date property owners notified 1-3-18						
Date signs posted 1-3-18						
Hearings:	Heard by	Date	Decision			
	Heard by	Date	Decision			
	Heard by	Date	Decision	=======================================		
BEGIN AI	PPLICATION HERE:		and the same of th			
1. Da	ta on Applicant(s) and C)wner(s):				
a.	Applicant(s) Name:	ESLIE A. PORTEI	₹			
		LIGOT AVENUE				
	INDEPEN	IDENCE, MO. 640	50			
	Phone: 816-803-2	546				
b.	Owner(s) Name:SAI	ME	14/			
	Address:					
	Phone:					
c.	Agent(s) Name:					

	Address:
d.	Applicant's interest in Property: OWNER
Gene	eral location (Road Name)29901 E. EASLEY ROAD
Prese	ent Zoning AG Requested Zoning RE
ARE	EA (sq. ft. / acres)11.68 ACRES +/-
Ü	I Description of Property: (Write Below or Attached 9) TACHED
Prese	ent Use of Property:RESIDENTIAL
Prop	osed Use of Property: RESIDENTIAL
Prop	osed Time Schedule for Development: NOW
NC Is an	t effect will your proposed development have on the surrounding properties? NE IS THE SAME IN THE SURROUNDING PROPERTIES y portion of the property within the established flood plain as shown on the FEMA Flood plain as shown on th
	, will any improvements be made to the property which will increase or decrease the
	ribe the source/method which provides the following services, and what effect the
	lopment will have on same:
a.	Water DIST. 15
b.	Sewage disposal SEPTIC
c.	Electricity KCP&L
d.	Fire and Police protection JACKSON COUNTY
Desc	ribe existing road width and condition: STANDARD ASPHALT SURFACE ROAD
	-


13.	What effect will proposed development have on existing road and traffic
	conditions? NONE
14.	Are any state, federal, or other public agencies approvals or permits required for the proposed
	development?NO
	If so, describe giving dates of application and status (include permit numbers and copies of same
	if issued):

Verification: I (We) hereby certify that all of the foregoing statements contained in any papers and/or plans submitted herewith are true to the best of my (our) knowledge and belief.

Signature	Date	
Property Owner(s) Lwlin A Pal		12-15-2017
Applicant(s):	-	
Contract Purchaser(s):		
STATE OF MO		
COUNTY OF Jackson.		
On this	, in the year o	f 2017 , before me
the undersigned notary public, personally appeared	heslie A	PORTER.
known to me to be the person(s) whose names	s(s) is/are subscribed	to the within instrument and
acknowledged that he/she/they executed the same for	or the purposes therein	contained.
In witness whereof, I hereunto set my hand and offi		oires 08-05-2018
Notary Public as placed		
	Notary St Commission	BRA J. MORRIS Public - Notary Seal ate of Missouri ned for Lafayette County on Expuss August 05, 2018
	My Commissi Commissi	on Name 434674







A PART OF THE N. 1/2, NE 1/4, SW 1/4 SEC 09, TWF 47, RC. 30 JACKSON COUNTY, MISSOURI CLASS OF PROPERTY - RURAL THE NAME OF STREET 12E N 44 173 01 A THAT OF THE WARM AND AND COMMENT OF IS SUSTAINED LANGER OF A THAT OF THE WARM AND AND COMMENT OF IS SUSTAINED LANGER OF A THAT OF A TH TAGOR, STATEMENT.
THE SALESCEN CONTRACTOR OF THE PROPERTY PROPERTY PROPERTY OF THE PROPERTY OF STATE ACCESSAINS CLAMBEL MUTS.

- MAZEL TO REPERTY ON TRUE ROOF G. WAS EXISTED BY.

- MAZEL TO REPERTY ON TRUE ROOF G. WAS EXISTED BY. BASTE, OF PERPING SAMUED AND TAKEN PAN OF THERED ESTATES

PARTITIONS ALONG A THERE DAMES IT ACCOUNTING WAS IN DITABLE CORRESON OF WASHINGTON AS A COUNTY OF THE WASHINGTON AS A COUNTY O

STREET DEBLOCKLON. STREET STREET BOOGE AND NOT ILLIAGO GIZ BEDINGO TON MUSIC OLGENS AND THE NEW ON WHITE NEWSTREET.

BUTCHNO THREE BUTCHNO (INS) SHI SETBROK (INV.S. MAC SHORN ALPECO),

PLANTAGOT TRENDS:
FOLE A PORTER MA DAMED TO PRESENTE TO BE LATERTH TO A FOLIA TO A FOLIA

SAME OF MISSLARY WING TRUE

THE RECORDS OF PROPERTY OF THE ABOVE ESTORED, RAIT THIS CAUSE THE SAME TO BE THIS WAY THE RECORDS THE SAME TO THE SECONDARY OF SAME THE SECONDARY OF SAME THE SECONDARY OF THE WAY SAME SECONDARY OF THE SECONDARY

FINAL PLAT RILEY ESTATES LOUS 1 THRU 3

STREET SHIPE IS STATE AND THE TAX COUNTY THE <u>-</u> A1 .0 100 DATE BROKEN UNFLATED 424 628 1 19 河の大井 LOT S A COP LOT > HATTELL ESTATE SEC. J. SO GEOFFEE

OR TAG.

NOT SECURITY INTO THE SECURITY OF THE

A PENEN THEREOF.

NAT PENENT ST IN MAN

APPROVED BY JACOBE COOKET, ACCOUNT

W COUNTSON LAYOFF.

STORY PARC

to 100m of their great displayed SECTION OF SECTION SEC MANAGEMENT STATE S H- 2008 MARINE NA NEW 77 Son 37 \$ 8 8 8 8

NO. ACTOR - 3.2809333. NO. ACTOR OF STATUS AND ACTOR OF STATE 1947 STATES STATES (2012) STATES (2012) STATES (2012) STATES (2012) STATES STATES (2012) STATES (2012



A PART OF THE SW 1/4 SECTION 09-T47N-E3CM FINAL PLAT OF RILEY ESTATES, LOTS 1 THRU 3 A SUBDIVISION IN JACKSON COUNTY, MISSOURI

BOCKNDARY & CONSTRUCTION SURVEYING, INC NO SURVEYING, INC NO SURVEYING SURVEYING OF SURVEYING SU Mr. A spile vice of poly and spiratory to take

Prince to delife and the test saw assure

SUMPTION SYSTEM SACTORS FOR TO A 25

IN THE COUNTY LEGISLATURE OF JACKSON COUNTY, MISSOURI

A RESOLUTION authorizing the Jackson County Legislature to hold a closed meeting on Monday, March 5, 2018, for the purpose of conducting privileged and confidential communications between itself and the Jackson County Counselor under section 610.021(1) of the Revised Statutes of Missouri, and closing all records prepared for discussion at said meeting.

RESOLUTION NO. 19753, March 5, 2018

INTRODUCED BY Scott Burnett, County Legislator

WHEREAS, the Jackson County Legislature desires to hold a closed meeting on Monday, March 5, 2018, during the regularly scheduled meeting of the Legislature; and,

WHEREAS, public notice of such closed meeting has been given by inclusion of this Resolution on the published agenda for said meeting; and,

WHEREAS, the purpose of such closed meeting is to conduct privileged and confidential communications between the Legislature and the Jackson County Counselor concerning the status of legal actions, causes of action, and/or litigation; and,

WHEREAS, such closed meeting is allowable under section 610.021(1) of the Revised Statutes of Missouri; now therefore,

BE IT RESOLVED by the County Legislature of Jackson County, Missouri, that the Legislature be authorized to hold a closed meeting during the regularly scheduled meeting of the Legislature on Monday, March 5, 2018, pursuant to section 610.021(1), RSMo, and closing all records prepared in connection therewith.

Effective Date: This Resolution shall be effe majority of the Legislature.	ctive immediately upon its passage by a
APPROVED AS TO FORM: Chief Deputy County Counselor	County Counselor
Certificate of Passage	
I hereby certify that the attached resol 2018, was duly passed onCounty Legislature. The votes thereon were a	ution, Resolution No. 19753 of March 5,, 2018 by the Jackson s follows:
Yeas	Nays
Abstaining	Absent
Date	Mary Jo Spino, Clerk of Legislature

IN THE COUNTY LEGISLATURE OF JACKSON COUNTY, MISSOURI

A RESOLUTION awarding a twelve-month term and supply contract for the furnishing of LEWeb law enforcement computer information services for use by various County departments to the Regional Justice Information Service (REJIS) Commission of St. Louis, MO, as an acquisition from another governmental entity.

RESOLUTION NO. 19754, March 5, 2018

INTRODUCED BY Alfred Jordan, County Legislator

WHEREAS, the Sheriff's and Prosecuting Attorney's Offices, the Department of Corrections, and the Drug Task Force have a need for law enforcement computer information services to check background information and obtain criminal histories; and,

WHEREAS, these services were previously supplied by the Alert II System, which has been phased out and replaced by services supplied by the Regional Justice Information Service (REJIS) Commission of St. Louis, MO, a quasi-governmental entity formed to provide these services to public sector agencies; and,

WHEREAS, pursuant to section 1030.2, <u>Jackson County Code</u>, 1984, the Director of Finance and Purchasing recommends the award of a term and supply contract to the REJIS Commission of St. Louis, MO, for the furnishing of LEWeb law enforcement computer information services for the upcoming twelve-month period, pursuant to the determination that the services can be obtained from another governmental entity at a price below that quoted by a private vendor; and,

WHEREAS, this award is made on an as needed basis and does not obligate Jackson County to pay any amount, with the availability of funds for specific purchases remaining subject to annual appropriation; now therefore,

BE IT RESOLVED by the County Legislature of Jackson County, Missouri, that award be made as recommended by the Director of Finance and Purchasing and that the County Executive is hereby authorized to execute a User Agreement with the REJIS Commission of St. Louis, MO, in a form to be approved by the County Counselor; and,

BE IT FURTHER RESOLVED that the Director of Finance and Purchasing is authorized to make all payments, including final payment on the Agreement, to the extent that sufficient appropriations to the using agencies are contained in the then current County budget.

Effective Date: This Resolution shall be effective immediately upon its passage by a majority of the Legislature.

APPROVED AS TO FORM:	
Chief Deputy County Counselor	County Counselor
Certificate of Passage	
I hereby certify that the attached resol 2018, was duly passed on	ution, Resolution No. 19754 of March 5 , 2018 by the Jackson County s:
Yeas	Nays
Abstaining	Absent
Date	Mary Jo Spino, Clerk of Legislature
This award is made on a need basis and does specific amount. The availability of funds for determined as each using agency places its or	specific purchases will, of necessity, be
2/28/18	A. Sall
Date	Chief Administrative Officer

REQUEST FOR LEGISLATIVE ACTION

Completed by County Counselor's Office:
Res/Qxd No.: 19754
Sponsor(s): Alfred Jordan
Date: March 5, 2018 March 5, 2018

SUBJECT	Action Requested			
1000	Resolution			
THE RESERVE OF THE PARTY OF THE	Ordinance			
16	The second second			
A Idea - Carlo	Project/Title: Awarding	a Twelve Month Term and Supply Contract for the furnishing of LEWeb Subscription		
	Services and other associ	lated services for use by the Sheriff's Office. Department of Corrections Prosecuting		
1 1 1 1 1 1 1 1 1 1 1 1 1 1 1 1 1 1 1 1	Attorney's Office, Munic	cipal Courts, Drug Task Force and the Family Support Division from the Reijs		
BUDGET	Commission of St. Louis	Missouri as an Acquisition From Other Government		
INFORMATION	Amount and a 11 I			
To be completed	Amount authorized by t	this legislation this fiscal year:		
By Requesting	Amount previously auth	donzed this fiscal year:		
Department and	Amount budgeted for th	d after this legislative action:		
Finance	Source of funding (nom	nt budgeted for this item * (including transfers): e of funding (name of fund) and account code number:		
	Source of funding (main	e of fund) and account code number:		
	* If account includes additional	funds for other expenses, total budgeted in the account is: \$		
	OTHER FINANCIAL IN	FORMATION:		
	No budget impact (no	o fiscal note required)		
	Term and Supply Con	ntract (funds approved in the annual budget); estimated value and use of contract:		
	Department:	Estimated Use:		
	Domonton			
	Department Sheriff's Office	Estimated Annual Use		
	Corrections	\$21,903.60		
	Prosecuting Attorney	\$ 7,388.88		
	Municipal Court	\$ 5,626.44 \$ 4,308.00		
	Drug Task Force	\$ 2,067.48		
	Family Support	\$ 1,654.92		
	Total	\$42,949.32		
		<u> </u>		
	Requesting approval by th	he Legislature of the Term and Supply Contract; the funds were already appropriated		
	through the annual budget	t adoption. Estimated Annual Use is for informational purposes only.		
	Prior Year Budget (if appl			
PRIOR	Prior Year Actual Amoun	t Spent (if applicable):		
LEGISLATION	Prior ordinances and (date			
CONTACT	Prior resolutions and (date): 19348 January 9, 2017			
INFORMATION	RLA drafted by (name, title, & phone): Barbara Casamanta, Durabasing, A Justiciana, and again			
REQUEST	RLA drafted by (name, title, & phone): Barbara Casamento, Purchasing Administrator, 881-3253			
SUMMARY	Jackson County Missouri	has annually entered into a Contract with Rejis (Regional Justice Information Service)		
	Commission for LEWeb S	Subscription Services and other associated convince to check become disconnected.		
F 20 20 30 1	Commission for LEWeb Subscription Services and other associated services to check background history, obtain criminal history and share information with other law enforcement agencies in the State of Missouri.			
		out of the state o		
	Pursuant to Section 1030.2	2 of the Jackson County Code, the Director of Finance and Purchasing recommends the		
	award of a twelve month t	term and supply contract for LEWeb Subscription Services and other associated		
Augint Commence	services for the Sheriff's C	Office, the Department of Corrections, the Prosecuting Attorney's Office Municipal		
	Courts, Drug Task Force a	and the Family Support Division to the Reijs Commission of St. Louis, Missouri as an		
IF SELL HERE	Acquisition From Other G	Fovernment.		
	This award is made as	Was mad 1911. 1 1 1 1 1 1 1 1 1 1 1 1 1 1 1 1 1		
	amount The availability	"as needed" basis and does not obligate Jackson County, Missouri to pay any specific		
	amount. The availability (of funds for specific purchases is subject to annual appropriations.		

CLE	ARANCE	T			
		Business License V	npleted (Purchasing & Dep /erified (Purchasing & Dep nce - Affirmative Action/P	eartment) N/A eartment) N/A revailing Wage (County Auditor's (Office) N/A
CON	MPLIANCE				
		☐ MBE Goals – N/A ☐ WBE Goals – N/A ☐ VBE Goals - N/A			
	ACHMENTS		ckson County, Missouri ac	counts.	North Agents
REV	TEW	Department Director:			Date: 217 18
	Finance (Budget Approval): If applicable Date:				
		Division Manager:	(lean Per	zro Baker	Date: 2/2/1/8
	County Counselor's Office: Date:				
Fisc		n (to be verified by I	Budget Office in Finan	ce Department)	
		Funds for this were encumbered from theFund in			
	There is a balance otherwise unencumbered to the credit of the appropriation to which the expenditure is chargeable and there is a cash balance otherwise unencumbered in the treasury to the credit of the fund from which payment is to be made each sufficient to provide for the obligation herein authorized.				
	Funds suffic	Funds sufficient for this expenditure will be/were appropriated by Ordinance #			
	Funds sufficient for this appropriation are available from the source indicated below. Account Number: Amount Not to Exceed:				
	Account N	umber:	Account Title:	Amount Not to Exceed	
	AT DE STEEL				
×	This award i	s made on a need basis a	nd does not obligate Jacksonecessity, be determined as	on County to pay any specific amous each using agency places its order.	nt. The availability of
	This legislat	ive action does not impac	ct the County financially ar	d does not require Finance/Budget	approval.

Total A Monthly Bill			Jackson County Agencies Billing as of 3/1/18			Y.
Description						
Description					Tota	1 Annual
Jackson County Circuit Court LEWeb Subscription Service \$ 39.75<	Customer #	Customer Name	Description	Monthly		Billed
Jackson County Family Court LEWeb Subscription Service 82.91 Total: MSHP MULES Connection Fee 55.00 \$ 1 Jackson County Dept. of Corrections LEWeb Subscription Service 560.74 \$ 6 Total: MSHP MULES Connection Fee 55.00 \$ 7 Jack County Drug Task Force LEWeb Subscription Service 90.29 \$ 1 Jack County Drug Task Force LEWeb Subscription Service 90.29 \$ 1 Jack County Drug Task Force LEWeb Subscription Service 90.29 \$ 1 Jackson County Prosecuting Attorney Client Based VPN Connection Maint-Annual Charge \$ 2 Total: MSHP MULES Connection Maint-Annual Charge \$ 3 Total: MSHP MULES Connection Fee-Billed Annually 96.53 \$ 4 Jackson County Prosecutor Office LEWeb Subscription Service-Billed Annually 96.53 \$ 1 Jackson County Prosecutor Office LEWeb Subscription Service \$ 3 3 Jackson County Prosecutor Office LEWeb Subscription Service <t< td=""><td>00030940</td><td>Jackson County Circuit Court</td><td>LEWeb Subscription Service</td><td></td><td>w</td><td>477.00</td></t<>	00030940	Jackson County Circuit Court	LEWeb Subscription Service		w	477.00
Total: MSHP MULES Connection Fee 55.00 \$ 2 Jackson County Dept. of Corrections LEWeb Subscription Service MSHP MULES Connection Fee 55.00 \$ 7 Total: MSHP MULES Connection Fee 55.00 \$ 7 Jack County Drug Task Force LEWeb Subscription Service 55.00 \$ 7 Jackson County Municipal Court Mobile Ticketing Exported to INCODE (Estimate) 350.00 \$ 2 Jackson County Municipal Court Mobile Ticketing Exported to INCODE (Estimate) 350.00 \$ 4 Total: Client Based VPN Connection Maint-Annual Charge \$ 2 Jackson County Prosecuting Attorney LEWeb Subscription Service - Billed Annually 96.53 \$ 1 Total: MSHP MULES Connection Fee-Billed Annually 55.00 \$ 1 Jackson County Prosecutor Office LEWeb Subscription Service Side 3 Jackson County Sheriff's Department LEWeb Subscription Service 3.325.30 \$ 3 Jackson County Sheriff's Department LEWeb Subscription Service 3.325.30 \$ 3 Jackson County Sheriff's Department LEWeb Subscription Service 3.325.30 \$ 3 Jackson County Sheriff's Department LEWeb Subscription Service 3.325.30 \$ 3 Jackson County Sheriff's Department LEWeb Subscription Service 3.325.30 \$ 3 Jackson County Sheriff's Department LEWeb Subscription Service 3.325.30 \$ 3 Jackson County Sheriff's Department LEWeb Subscription Service 3.325.30 \$ 3 Jackson County Sheriff's Department LEWeb Subscription Service 3.325.30 \$ 3 Jackson County Sheriff's Department LEWeb Subscription Service 3.325.30 \$ 3 Jackson County Sheriff's Department LEWeb Subscription Service 3.325.30 \$ 3 Jackson County Sheriff's Department LEWeb Subscription Service 3.325.30 \$ 3 Jackson County Sheriff's Department LEWeb Subscription Service 3.325.30 \$ 3 Jackson County Sheriff's Department 3.325.30 \$ 3 Jackson County Prosecution Service 3.325.30 \$ 3 Jackson County Department 3.325.30 \$ 3 Jackson County Department 3.325.30 \$ 3 J		Jackson County Family Court	LEWeb Subscription Service			994.92
			MSHP MULES Connection Fee	55.00		660.00
		Total:			₩.	2,131.92
NSHP MULES Connection Fee S5.00 S 7	00031014	Jackson County Dept.of Corrections	LEWeb Subscription Service	560.74	w	6,728.88
Total:			MSHP MULES Connection Fee	55.00		660.00
LEWeb Subscription Service LEWeb Subscription Service S5.00		Total:			\$	7,388.88
MSHP MULES Connection Fee 55.00	00030989	Jack County Drug Task Force	LEWeb Subscription Service	90.29	₩.	1,083.48
Client Based VPN Connection MaintAnnual Charge \$ 2,			MSHP MULES Connection Fee	55.00		660.00
Total: Jackson County Municipal Court Mobile Ticketing Exported to INCODE (Estimate) 350.00 \$			Client Based VPN Connection MaintAnnual Charge			324.00
Jackson County Municipal Court Mobile Ticketing Exported to INCODE (Estimate) 350.00 \$ Client Based VPN Connection MaintAnnual Charge \$		Total:			\$	2,067.48
Total: Client Based VPN Connection MaintAnnual Charge \$	00031173	Jackson County Municipal Court	Mobile Ticketing Exported to INCODE (Estimate)	350.00	·	4,200.00
Total: LEWeb Subscription Service-Billed Annually Total: MSHP MULES Connection Fee-Billed Annually 55.00 Total: Jackson County Prosecutor Office LEWeb Subscription Service MSHP MULES Connection Fee 55.00 \$ Jackson County Prosecutor Office LEWeb Subscription Service MSHP MULES Connection Fee 55.00 \$ Total: 1,325.30 \$			Client Based VPN Connection MaintAnnual Charge			108.00
Jackson County Prosecuting Attorney LEWeb Subscription Service-Billed Annually 96.53 \$		Total:			S	4,308.00
Total: MSHP MULES Connection Fee-Billed Annually 55.00 \$	00030999	Jackson County Prosecuting Attorney	LEWeb Subscription Service-Billed Annually	96.53	₩.	1,158.36
Jackson County Prosecutor Office MSHP MULES Connection Fee Total: Sackson County Sheriff's Department LEWeb Subscription Service \$ 1,325.30 \$			MSHP MULES Connection Fee-Billed Annually	55.00		660.00
Total: LEWeb Subscription Service MSHP MULES Connection Fee 55.00 Total: 1,325.30 \$		Total:			\$	1,818.36
Total: MSHP MULES Connection Fee 55.00 \$ Jackson County Sheriff's Department LEWeb Subscription Service 1,325.30 \$	00031015	Jackson County Prosecutor Office	LEWeb Subscription Service	262.34	₩.	3,148.08
Jackson County Sheriff's Department LEWeb Subscription Service 1,325.30 \$			MSHP MULES Connection Fee	55.00		660.00
Jackson County Sheriff's Department LEWeb Subscription Service 1,325.30 \$		Total:			\$	3,808.08
	00031013	Jackson County Sheriff's Department	LEWeb Subscription Service	1,325.30		15,903.60

IN THE COUNTY LEGISLATURE OF JACKSON COUNTY, MISSOURI

A RESOLUTION awarding a contract on Bid No. PW 04-2018 for the 2018 Bridge Sealing Project, Bridge Deck Sealing, No. 3222 to Comanche Construction, Inc., of Olathe, KS, at an actual cost to the County not to exceed \$119,813.72, and authorizing the Director of Public Works to approve line item adjustments under this contract at no additional cost to the County.

RESOLUTION NO.19755, March 5, 2018

INTRODUCED BY Greg Grounds, County Legislator

WHEREAS, the Director of Public Works has solicited formal written bids on Bid No. PW 04-2018 for the 2018 Bridge Sealing Project, Bridge Deck Sealing, No. 3222, for use by the Public Works Department; and,

WHEREAS, notifications were distributed through advertisement and online posting and four responses were received as follows:

	<u>VENDOR</u>	BID
	Comanche Construction, Inc. Olathe, KS	\$119,813.72
	Vance Brothers Kansas City (Jackson County), MO	\$196,356.20
	MTS Contracting, Inc. North Kansas City, MO	\$254,826.15
	PCi Roads St. Michael, MN	\$292,034.30
and,		

WHEREAS, the Director of Public Works recommends that the contract be awarded to Comanche Construction, Inc., of Olathe, KS, for the reason that it has submitted the lowest and best bid; and,

WHEREAS, the County reserved the right to adjust the quantities up or down to any and all bids to accommodate available funds within the bid specifications; and,

WHEREAS, in the event that line item adjustments to the contract become necessary, it is appropriate that the Director of Public Works be authorized to approve said line item adjustments to the extent there is no additional cost to the County; now therefore,

BE IT RESOLVED by the County Legislature of Jackson County, Missouri, that award be made as recommended by the Director of Public Works and that the County Executive be and hereby is authorized to execute any documents necessary to the accomplishment of the award; and,

BE IT FURTHER RESOLVED that the Director of Public Works be and hereby is authorized to make adjustments in the contract line item quantities to the extent that there will be no further funding obligation to the County; and,

BE IT FURTHER RESOLVED that the Director of Finance and Purchasing is authorized to make all payments, including final payment on the contract.

Effective Date: This Resolution shall be effective immediately upon its passage by a majority of the Legislature.

APPROVED AS TO FORM	И :	
Chief Deputy County Cour	nselor	County Counselor
∦ Certificate of Passage		
	on	ution, Resolution No. 19755 of March 5, , 2018 by the Jackson County s:
Yeas		Nays
Abstaining		Absent
Date		Mary Jo Spino, Clerk of Legislature
the expenditure is charge	able and there is a coof the fund from whi	to the credit of the appropriation to which cash balance otherwise unencumbered in ch payment is to be made each sufficient
ACCOUNT NUMBER: ACCOUNT TITLE:	004 1507 58040 Special Road and E Road & Highways	
NOT TO EXCEED:	\$119,814.00	
3/1/18		13000
Date		Chief Administrative Officer

REQUEST FOR LEGISLATIVE ACTION

Completed by County Counselor's Office: Res/@xd No.: 19755

Sponsor(s): Greg Grounds
Date: March 5, 2018

SUBJECT	Action Requested Resolution									
	Ordinance									
	Project/Title: Awarding the 2018 Brithe terms and conditions of Invitation		, PN 3222, to Comanche	Construction, Inc. under						
BUDGET										
INFORMATION	Amount authorized by this legislation			\$119,813.72						
To be completed	Amount previously authorized this f			\$ 0.00						
By Requesting Department and	Total amount authorized after this le			\$119,813.72						
Finance	Amount budgeted for this item * (in Source of funding (name of fund) ar		CDOM / TO Dub	\$119,813.72						
	Source of funding (name of fund) at	id account code number,	004 Proje	-1507-58040 Special						
	* If account includes additional funds for other	expenses, total budgeted in the	account is: 500,000.00							
	OTHER FINANCIAL INFORMATION	OM.								
	No budget impact (no fiscal note									
	Prior Year Budget (if applicable): Prior Year Actual Amount Spent (if applicable):									
PRIOR	Prior Year Actual Amount Spent (If applicable): Prior ordinances and (date): N/A									
LEGISLATION	Prior resolutions and (date):									
CONTACT INFORMATION	RLA drafted by: Earl Newill, Chief Engineer, 816 401-6401 cell									
REQUEST SUMMARY	The Department of Public Works has bud bid documents were prepared under Bid N Advertisement was posted once in the Dai Website. Sealed proposals were opened of detailed bid tabulation is attached. A sum	To. PW04-2018 to accomplisibly Record and the bidding in February 20, 2018 at the control of the	th the work. Information was posted on the offices of Public Works with	ne "Public Purchase"						
	BIDDER	City and State	BIDS							
	Comanche Construction, Inc	Olathe, KS	\$119,813	.72						
	Vance Brothers, Inc	Kansas City, MO.	\$196,356							
	MTS Contracting, Inc.	N. Kansas City, MO	\$254,826							
	PCi Roads	St. Michael, MN	\$292,034	.30						
	The Department of Public Works recommand best bidder. We request that 1. A Resolution be prepared author Construction, Inc. 2. That the Director of Finance be 3. That the Director of Public Worth the extent that there will be no ferror and best of the extent that there will be no ferror and best of the extent that there will be no ferror and best of the extent that there will be no ferror and best of the extent that there will be no ferror and best of the extent that there will be no ferror and best of the extent that there will be no ferror and best of the extent that there will be no ferror and best of the extent that there will be no ferror and best of the extent that there will be no ferror and best of the extent that there will be no ferror and best of the extent that there will be no ferror and best of the extent that there will be no ferror and best of the extent that there will be no ferror and best of the extent that there will be no ferror and best of the extent that there will be no ferror and best of the extent that there will be no ferror and best of the extent that there will be no ferror and best of the extent that there will be no ferror and best of the extent that the extent that there will be no ferror and best of the extent that the ex	rizing the County Executive authorized to encumber \$11 ks be authorized to approve urther funding obligation by	to execute this construction 9,813.72 to cover the costs. adjustments in the construc	n contract with Comanche						
CLEARANCE	Tax Clearance Completed (Purcha									
2.	Business License Verified (Purcha) Chapter 6 Compliance - Affirmati		ca (County Auditor's Of	fice)						
ATTACHMENTS	Bid Tabulation, JC Tax Clearance, Co									
	Company, Bridge Deck List and Map									
REVIEW	Department Director: Brian D. Gaddie	e, P.E.	-	Date: 2 · 23 · 2010						
	Finance (Budget Approval): If applicable			Date: 2 23 2010 Date: 2 -23-18						
	Division Manager:			Date:						

_	County Counselor's Office:	Date:

Fiscal Information (to be verified by Budget Office in Finance Department)

X	This expenditure was included in the	e annual budget.	
	Funds for this were encumbered from	om the	Fund in
	There is a balance otherwise unence is chargeable and there is a cash bal payment is to be made each sufficient	lance otherwise unencumbered in	the treasury to the credit of the fund from which
	Funds sufficient for this expenditure	e will be/were appropriated by O	rdinance #
	Funds sufficient for this appropriati	on are available from the source	indicated below.
	Account Number:	Account Title:	Amount Not to Exceed:
	004-1507-58040	Special Projects	\$119,813.72
	This award is made on a need basis funds for specific purchases will, of		ounty to pay any specific amount. The availability of h using agency places its order.
	This legislative action does not imp	act the County financially and do	oes not require Finance/Budget approval.

Fiscal Note:

This expenditure was included in the Annual Budget.

PC#

Date:	February 23, 2018		RES#	19755
Depa	rtment / Division	Character/Description	Not	to Exceed
Special Road	& Bridge Fund - 004			
1507 - Special	Projects	58040 - Roads & Highways	\$	119,814
			-	
			. —	
	<u> </u>		. —	Œ "
21			÷ :	
			-	
			-	
		<u></u>	-	
	-	/		
			1	
			-1 7 1	
	AF.); <u> </u>	
			÷ 5	
			\$	119,814

County Auditor / Budget Officer



2018 Bridge Deck SealingCOUNTY PROJECT NO. 3222 - BID NO. PW 04-2018

LIST OF BIDDERS

UNOFFICIAL

Bid Tab Prepared By: Ric Johnson, PE, ENV SP (816-881-4499)

BID OPENING DATE AND TIME:

February 20, 2018 2:05 P.M.

Note:	This is an unofficial bid tabulation the evaluation of such bids.	n and only reflects the init	ial reading of the	bids received, not
NO.	Firm	City and State	Amount Bid	% above Low
1	Comanche Construction, Inc.	Shawnee Mission, KS	\$119,813.72	0.00%
2	Vance Brothers, Inc.	Kansas City, MO	\$196,356.20	63.88%
3	MTS Contracting, Inc.	North Kansas City, MO	\$254,826.15	112.69%
4	PCi Roads, LLC	St. Michael, MN	\$292,034.30	143.74%
	Engineer's Estimate	Independence, MO	\$90,047.20	-24.84%

Bid Opening Date and Time: February 20, 2018 at 2:00 P.M. NOTE: This is an Unofficial bid tabulation and only reflects the initial reading of the bids received, not the evaluation of such bids.

Bid Tabulation for 2018 Bridge Deck Sealing Jackson County Project No. 3222 - Bid No. PW-04-2018

Department of Public Works - Engineering Division

UNOFFICIAL

Numbers highlighted in Yellow denote mathematical error.

				•		2		3		4			
This project is funded and Administered by Jackson County, MO.	Administered	d by Jackson	Comanche (Comanche Construction, Inc. Shawnee Mission, KS	Vance Kans	Vance Brothers, Inc. Kansas City, MO	MTS C. North K.	MTS Contracting, Inc. North Kansas City, MO	PCI St. N	PCi Roads, LLC St. Michael, MN	Engineel	Engineers Estimate	Avg. unit \$ of 3 lowest
Item No Description	Onit	No. Units	Unit Price	Total Amt. Bid	Unit	Total Amt Bid	Unit Price	Total Amt Bid	Unit	Total Amt. Bid	Unit	Total Amt. Estimated	Bids Received
1 Deck Sealing	RS	106,309	1.08	114,813,72	1.80	191,356.20	2,35	249,826.15	2.70	287,034,30	\$ 0.80	85,047,20	1.74
2 Force Account	FA	-	5,000.00	5,000,00	5,000 00	5,000,00	5,000.00	2,000.00	5,000.00	2,000 00	\$5,000.00	5,000.00	5,000.00
Total Amount Bid for Project =	11			119,813.72		196,356,20		254,826.15		292,034,30		90,047,20	
Received Bid Totals				\$119,570.00				\$254,900.00					
Math or Extension Error Total Amount	Fotal Amount		J	-\$243.72				\$73.85					
Extension error line (s) (Item No. Above) 77	em No. Abov	(e) 22		-			_	-					

Notes: The County reserves the right to adjust the quantities up or down to any and all bid items to accommodate available funds.

Confirmation Memorandum Jackson County Missouri - Department of Public Works

TO:

Dana Tadlock

Taxpayer Services Supervisor

Collection Department

FROM:

Ric Johnson, PE, ENV SP

Project Manager **Engineering Division**

DATE:

February 21, 2018

SUBJECT:

Request for Tax Clearance on Low Bidder

2018 Bridge Deck Sealing

Project No. 3222 - Bid Number PW 04-2018

In accordance with County Ordinance 1208, Sections 1003.01 and 1070, the Director of Public Works requests that the below listed Company and/or individuals be verified as being listed and assessed on the County tax rolls, and is in no way delinquent on any taxes payable to the County.

> Comanche Construction, Inc. P.O. Box 14158 Shawnee Mission, KS 66285

Information needed: Type of tax due, amount of tax, and if account is paid or unpaid. (If account is unpaid please include a printout of statement). Place amount paid/amount due under type that applies.

Type of Tax	Amount Paid	<u>Amount</u> <u>Due</u>
BUSINESS	\longrightarrow	_6_
MERCHANTS	-6	0
INDIVIDUAL	0	6
REAL ESTATE		6

Signature (Person Verifying)

Date: 02/20/18

CC: Design Contract File



Jackson County, Mo Certificate of Compliance

Issued To: Comanche Construction, Inc.

Whose Affirmative Action Plan has been approved and found to be in compliance Chapter 6 Jackson County Code which prohibits discriminatory employment practices and promotes equal employment opportunity by contractors doing business with Jackson County,

This certificate is effective for a twelve (12) month period following its date of execution.

Executed this 1st day of January, 2018.

COMPLIANCE REVIEW OFFICER
JACKSON COUNTY, MISSOURI

Certificate ID: 180112131711V1430



MISSOURI ONLINE BUSINESS FILING



Gen. Business - For Profit Details as of 2/21/2018

Business Entity Fees & Forms			Required Fig.
Business Entity FAQ	File Documents - select the filing from the "Filing Type" drop-down lis	it, then click FILE ONLINE.	
Business Entity Home Page	File Registration Reports - click FILE REGISTRATION REPORT. Copies or Certificates - click FILE COPIES/CERTIFICATES.		
Business Entity Online Filing			
Business Outreach Office	RETURN TO SEARCH RESULTS	Select filing from the list, FILE ONLI	INE
Business Entity Contact Us	Filing ORDER COPIES/	Type Amended Articles Accepting Professional Corp	
UCC Online Filing	CERTIFICATES		
Secretary of State Home Page	General Information Filings Address Contact(s)		
	Name(s) COMANCHE CONSTRUCTION, INC.	Address 16510 WEST 119TH STREET OLATHE, KS 66061	
	Type Gen. Business - For Profit	Charler No. F00215836	
	Domesticity Foreign	Home State KS	
	Registered Agent <u>MRA Services.Inc.</u> One Petiticost Lane, 1010 Walnut, Suite 500 Kansas City, M0 64108	Stalus Good Standing	
		Date Formed 11/28/1979	
	Duration Perpetual		
	Report Due 12/31/2018		
	The Information contained on this page is provided as a public subcontractors or their employees do not make any warranty, e or usefulness of any information, apparatus, product or process	expressed or implied, or assume any legal liability for the accur	racy, completenes

DC, FL, GA, HI, ID, IL, IN, IA, KS, KY, LA, ME, MD, MA, MI, MN, MS, MO, MT, NE, NV, NH, NJ, NM, NY, NC, ND, OH, OK, OR, PA, RI, SC, SD, TN, TX, UT, VT, VA, WA, WV, WI, WY. INCORPORATED IN: Indiana.



Hartford Fire Insurance Company (NAIC #19682)

BUSINESS ADDRESS: One Hartford Plaza, Hartford, CT 06155 - 0001. PHONE: (860) 547-5000. UNDERWRITING LIMITATION b/: \$1,251,462,000. SURETY LICENSES c,f/: AL, AK, AZ, AR, CA, CO, CT, DE, DC, FL, GA, GU, HI, ID, IL, IN, IA, KS, KY, LA, ME, MD, MA, MI, MN, MS, MO, MT, NE, NV, NH, NJ, NM, NY, NC, ND, OH, OK, OR, PA, PR, RI, SC, SD, TN, TX, UT, VT, VA, WA, WV, WI, WY. INCORPORATED IN: Connecticut.

Hartford Insurance Company of Illinois (NAIC #38288)

BUSINESS ADDRESS: One Hartford Plaza, Hartford, CT 06155 - 0001, PHONE: (860) 547-5000. UNDERWRITING LIMITATION b/: \$125,797,000. SURETY LICENSES c,f/: CT, HI, IL, MI, NY, PA. INCORPORATED IN: Illinois.

Hartford Insurance Company of the Midwest (NAIC #37478)

BUSINESS ADDRESS: One Hartford Plaza, Hartford, CT 06155 - 0001. PHONE: (860) 547-5000. UNDERWRITING LIMITATION b/: \$49,143,000. SURETY LICENSES c,f/: AL, AK, AZ, AR, CA, CO, CT, DE, DC, FL, GA, HI, ID, IL, IN, IA, KS, KY, LA, ME, MD, MA, MI, MN, MS, MO, MT, NE, NV, NH, NJ, NM, NY, NC, ND, OH, OK, OR, PA, RI, SC, SD, TN, TX, UT, VT, VA, WA, WV, WI, WY. INCORPORATED IN: Indiana.

Hartford Insurance Company of the Southeast (NAIC #38261)

BUSINESS ADDRESS: One Hartford Plaza, Hartford, CT 06155 - 0001. PHONE: (860) 547-5000. UNDERWRITING LIMITATION b/: \$5,644,000. SURETY LICENSES c,f/: CT, FL, GA, KS, LA, MI, PA. INCORPORATED IN: Connecticut.

Hudson Insurance Company (NAIC #25054)

BUSINESS ADDRESS: 100 William Street, 5th Floor, New York, NY 10038. PHONE: (212) 978-2800. UNDERWRITING LIMITATION b/: \$45,316,000. SURETY LICENSES c,f/: AL, AK, AZ, AR, CA, CO, CT, DE, DC, FL, GA, HI, ID, IL, IN, IA, KS, KY, LA, ME, MD, MA, MI, MN, MS, MO, MT, NE, NV, NH, NJ, NM, NY, NC, ND, OH, OK, OR, PA, PR, RI, SC, SD, TN, TX, UT, VT, VA, WA, WV, WI, WY. INCORPORATED IN: Delaware.

±_ Back To Top

1

IMT Insurance Company (NAIC #14257)

BUSINESS ADDRESS: P.O. Box 1336, Des Moines, IA 50306 - 1336. PHONE: (515) 327-2777. UNDERWRITING LIMITATION b/: \$17,908,000. SURETY LICENSES c,f/: AZ, IL, IA, MN, MO, NE, ND, SD, WI. INCORPORATED IN: Iowa.

Indemnity Company of California (NAIC #25550)

BUSINESS ADDRESS: P. O. BOX 19725, IRVINE, CA 92623 - 9725. PHONE: (949) 263-3300. UNDERWRITING LIMITATION b/: \$1,631,000. SURETY LICENSES c,f/: AL, AK, AZ, AR, CA, CO, DE, DC, GA, HI, ID, IN, KS, KY, LA, MD, MA, MI, MN, MS, MO, MT, NE, NV, NH, NJ, NM, NC, ND, OK, OR, PA, RI, SC, SD, TX, UT, VT, VA, WA, WV, WY. INCORPORATED IN: California.

Indemnity Insurance Company of North America (NAIC #43575)

BUSINESS ADDRESS: 436 WALNUT STREET, P.O. Box 1000, Philadelphia, PA 19106. PHONE: (215) 640-1000. UNDERWRITING LIMITATION b/: \$12,965,000. SURETY LICENSES c,f/: AL, AK, AZ, AR, CA, CO, CT, DE, DC, FL, GA, HI, ID, IL, IN, IA, KS, KY, LA, ME, MD, MA, MI, MN, MS, MO, MT, NE, NV, NH, NJ, NM, NY, NC, ND, OH, OK, OR, PA, RI, SC, SD, TN, TX, UT, VT, VA, VI, WA, WV, WI, WY. INCORPORATED IN: Pennsylvania.

Indemnity National Insurance Company (NAIC #18468)

BUSINESS ADDRESS: 4800 Old Kingston Pike, Knoxvillé, TN 37919. PHONE: (865) 934-4360. UNDERWRITING LIMITATION b/: \$1,311,000. SURETY LICENSES c,f/: AL, AZ, AR, CO, GA, KY, LA, MS, NV, NM, OK, SC, TN, TX, UT. INCORPORATED IN: Mississippi.

Indiana Lumbermens Mutual Insurance Company (NAIC #14265)

BUSINESS ADDRESS: 2005 Market Street, Suite 1200, Philadelphia, PA 19103. PHONE: (267) 825-9206. UNDERWRITING LIMITATION b/: \$1,664,000. SURETY LICENSES c, f/: AL, AK, AZ, AR, CA, CO, CT, DE, DC, FL, GA, HI, ID, IL, IN, IA, KS, KY, LA, ME, MD, MA, MI, MN, MS, MO, MT, NE, NV, NH, NJ, NM, NY, NC, ND, OH, OK, OR, PA, RI, SC, SD, TN, TX, UT, VT, VA, WA, WV, WI, WY. INCORPORATED IN: Indiana.

Inland Insurance Company (NAIC #23264)

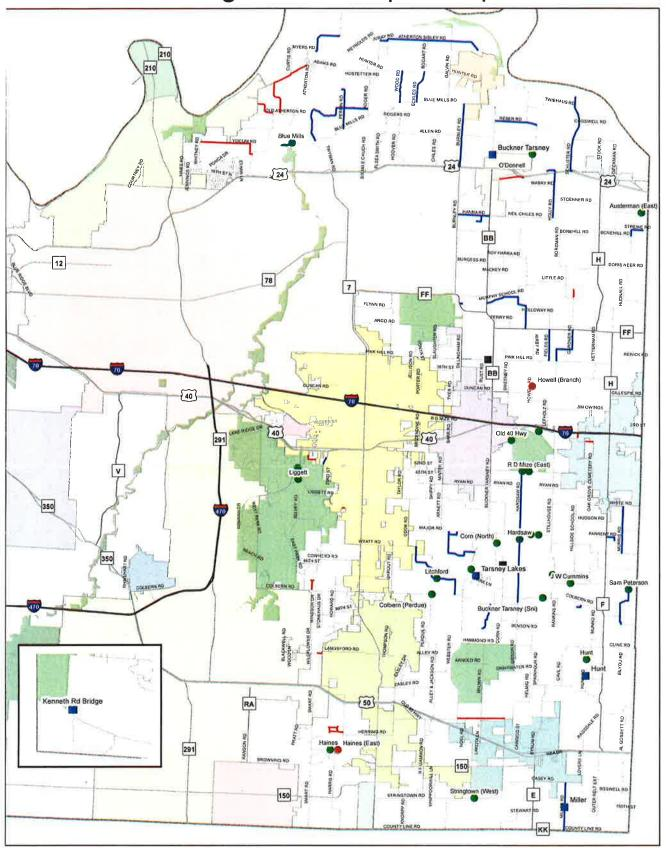
BUSINESS ADDRESS: P.O. Box 80468, Lincoln, NE 68501. PHONE: (402) 435-4302. UNDERWRITING LIMITATION b/: \$20,687,000. SURETY LICENSES c,f/: AZ, CO, IA, KS, MN, MO, MT, NE, ND, OK, SD, WY, INCORPORATED IN: Nebraska.

Insurance Company Of North America (NAIC #22713)

BUSINESS ADDRESS: 436 WALNUT STREET, P.O. Bóx 1000, Philadelphia, PA 19106. PHONE: (215) 640-1000. UNDERWRITING LIMITATION b/: \$25,016,000. SURETY LICENSES c,f/: AL, AK, AZ, AR, CA, CO, CT, DE, DC, FL, GA, GU, HI, ID, IL, IN, IA, KS, KY, LA, ME, MD, MA, MI, MN, MS, MO, MP, MT, NE, NV, NH, NJ, NM, NY, NC, ND, OH, OK, OR, PA, PR, RI, SC, SD, TN, TX, UT, VT, VA, WA, WV, WI, WY. INCORPORATED IN: Pennsylvania.

ion Only	Estimated for a fo	8.0	30.2	26.0	13.9	17.6	14.4	13.1	10.1	8.44	16.0	10.5	9.6	9.9	16.2	21.7	16.5	13.7	11.7	5.9	11.7	32.6	32.6	386.6
For Information Only	Application Rate (SF/Gal)	275	275	275	275	275	275	275	275	275	275	275	275	275	275	275	275	275	275	275	275	275	275	
	TOTAL BERIDGE AREA (SF)	2,190	8,304	7,152	3,812	4,837	3,948	3,593	2,785	12,314	4,390	2,882	2,641	2,731	4,445	5,970	4,539	3,762	3,227	1,623	3,227	8,970	8,967	106,309
	Deck Side Profile (SF)	118	430	277	153	255	208	152	153		228	142	135	155	197	247	195	160	170	8/	170	360	362	G AREA =
	Barrier Rail (SF)									622														TOTAL BRIDGE DECK SEALING AREA
	Corral Rail Curb (SF)															180								RIDGE DE
	Between Concrete Posts (SF)		303	210	117	175	140	117			175	128	105			93	140	105	117	58	117	342	337	TOTAL BE
	eteronoO (38) eteo9		207	146	84	123	100	84			123	92	22			123	100	2.2	84	46	84	174	174	
	Bridge Deck Area (SF)	1,491	7,740	908'9	3,588	4,437	3,625	3,640	2,668	11,507	3,973	2,465	2,349	2,697	4,720	5,476	4,329	3,552	2,958	1,739	2,958	8,424	8,463	
	Field Width (Feet)	21	30	41	39	59	59	40	58	37	59	29	59	29	40	37	37	37	59	37	59	39	39	
	Field Length (Feet)	71	258	166	92	153	125	91	95	311	137	82	81	93	118	148	117	96	102	47	102	216	217	
	Bridge Type	Guardrail (Top-Mounted) Skewed	Corral Rail Skewed	Corral Rail Straight	Corral Rail Straight	Corral Rail Straight	Corral Rail Skewed	Corral Rail Skewed	Guardrail (Side-Mounted) Skewed	Barrier Rail - Curved	Corral Rail Straight	Corral Rail Straight	Corral Rail Straight	Guardrail (Side-Mounted) Straight	Guardrail (Top-Mounted) Skewed	Corral Rail Straight	Corral Rail Straight	Corral Rail Skewed	Corral Rail Skewed	Corral Rail Skewed	Corral Rail Straight	Corral Rail Skewed	Corral Rail Skewed	
	No. Bridge Name	Austerman East	Blue Mills	Buckner Tarsney	Colbern @ Perdue	Colbern @ Sni-a-bar	Corn North		JW Cummins	Liggett	10 Litchford	11 Nebgen East	12 Nebgen West	13 O'Donnell	14 Old Hwy 40	15 Old Hwy 40 East	16 RD Mize @ Hardsaw	17 RD Mize East	18 Sam Peterson	19 Stillhouse	20 Stringtown	21 Woods Chapel A West	22 Woods Chapel B East	0
Į	° N	_	7	က	4	2	9	7	∞	ი	19	7	12	13	14	15	16	17	18	19	20	21	22	

2018 Road Program and Capital Improvements





	2018						
Capital Projects	Design	Construction					
Kenneth Bridge		×					
Tarsney Lake Bridge	x	x					
Buckner Tarsney	x						
Hunt Bridge		x					
Miller Bridge	x	×					
Bridge Repairs	x	×					
Guardrail Installation	х	×					

	Miles	Miles
	2017	2018
Chip Seal	31.8	41
Asphalt Overlay	15	10.6
Crack Seal	11.5	17.4
Pavement Marking	23.8	18.8

Revised 11:20:20

IN THE COUNTY LEGISLATURE OF JACKSON COUNTY, MISSOURI

A RESOLUTION transferring \$2,000.00 within the 2018 General Fund to cover the cost of an arbitrage related calculation in connection with a County 2013 bond issuance.

RESOLUTION NO. 19756, March 5, 2018

INTRODUCED BY Dennis Waits, County Legislator

WHEREAS, by Ordinance 5062, dated December 6, 2017, the Legislature did establish certain Reserve Accounts for certain budget lines within the 2018 County budget; and,

WHEREAS, certain funds appropriated in such a Reserve Account within the 2018 General Fund are needed to cover the cost of a required arbitrage rebate calculation in connection with a County 2013 bond issuance; and,

WHEREAS, there are numerous disputes between the County Executive and the Legislature regarding the validity of Ordinance 5062, relating to its construction and interpretation, and multiple related issues; and,

WHEREAS, the Chief Administrative Officer has recommended the adoption of this Resolution, without waiving any previous position taken in reliance upon the memorandum of the County Counselor dated December 22, 2017, regarding Ordinance 5062, and without waiving any position taken in reliance upon other legal memorandums provided by the Office of the County Counselor; and,

WHEREAS, the Legislature recognizes that funds identified as Reserve Funds in the adopted 2018 budget within the General Fund are required to be designated for use for the required arbitrage rebate calculation; and,

WHEREAS, the Chief Administrative Officer has requested that the funds identified in this Resolution be made available for such use by the within the Finance and Purchasing Department within the 2018 budget; and,

WHEREAS the Legislature agrees that funds described in this Resolution should be made available for such use by posting to certain budget line items in the General Fund non-departmental budget or otherwise for calendar year 2018 by the County Treasurer; now therefore,

BE IT RESOLVED by the County Legislature of Jackson County, Missouri, that the following transfer or equivalent documentation/identification, to accomplish posting of the funds in the budget management system so that the funds are available for immediate use and expenditure within the 2018 budget, be and hereby is authorized:

DEPARTMENT/DIVISION	CHARACTER/DESCRIPTION	FROM	<u>TO</u>
General Fund Reserve 001-8006	56835 – Reserve Operating	\$2,000	
Non-Departmental 001-5101	56080-Other Professional Srvs		\$2,000

Effective Date: This Resolution shall be effective immediately upon its passage by a majority of the Legislature.

APPROVED AS TO FORM: Chief Deputy County Counse	or County Counselor	
Certificate of Passage		
I hereby certify that the att was duly passed on County Legislature. The vote	ached resolution, Resolution No. 19756 , 2018 s thereon were as follows:	of March 5, 2018 B by the Jacksor
Yeas	Nays	
Abstaining	Absent	
Date	Mary Jo Spino, Clerk of Le	egislature
identification to accomplish p	e-described transfer or equivalent docu osting of the funds in the County's bud vailable for immediate use and expenditu	lget managemen
ACCOUNT NUMBER: ACCOUNT TITLE:	001 8006 56835 General Fund Reserve	
NOT TO EXCEED:	\$2,000.00	
<u>3/1/(8</u> Date	Chief Administrative Office	

REQUEST FOR LEGISLATIVE ACTION

Completed by County Counselor's Office: Res/Quxl No.: 19756

Sponsor(s): Date:

Dennis Waits March 5, 2018

SUBJECT	Action Requested ☐ Resolution ☐ Ordinance Project/Title: A RESOLUTION to transfer \$2,000 from the General Fund General Fund Non-Departmental Other Professional Services Account.	Reserve Operating Account to the
BUDGET INFORMATION To be completed By Requesting Department and Finance	Amount authorized by this legislation this fiscal year: Amount previously authorized this fiscal year: Total amount authorized after this legislative action: Amount budgeted for this item * (including transfers): Source of funding (name of fund) and account code number; FROM ACCT: 001-8006-56835 General Fund; Reserve; Reserve-Operating TO ACCT: 001-5101-56080 General Fund; 5101 Non-Departmental; Other Professional Services * If account includes additional funds for other expenses, total budgeted in the account is: \$ OTHER FINANCIAL INFORMATION: No budget impact (no fiscal note required) Term and Supply Contract (funds approved in the annual budget); estim Department: Estimated Use: \$ Prior Year Budget (if applicable): Prior Year Actual Amount Spent (if applicable):	\$2,000 \$2,000 FROM AMOUNT: \$2,000 TO AMOUNT: \$2,000
PRIOR LEGISLATION	Prior ordinances and (date): 5062 (12/6/2017) Prior resolutions and (date):	
CONTACT INFORMATION	RLA drafted by (name, title, & phone): John Gordon, Treasurer, 881-1320	
REQUEST SUMMARY	This Resolution will transfer funds from a Reserve Operating account into the Professional Services account to be designated for the payment to George K calculation relating to the Series 2013 bonds.	
CLEARANCE	Tax Clearance Completed (Purchasing & Department) Business License Verified (Purchasing & Department) Chapter 6 Compliance - Affirmative Action/Prevailing Wage (County Action)	Auditor's Office)
ATTACHMENTS	2 100	

REVI	EW	Department Director:		Date:
		Finance (Budget Approval): If applicable		Date: Z/zn/s
		Division Manager:		Date:
-		County Counselor's Office:		Date:
Fiscal	Information	n (to be verified by Budge	et Office in Finance Department)	**************************************
11				
	This expend	iture was included in the annua	al budget.	
	Funds for th	is were encumbered from the	Fund in	
	is chargeable	e and there is a cash balance ot	d to the credit of the appropriation to which the expe herwise unencumbered in the treasury to the credit of povide for the obligation herein authorized.	
	Funds suffic	ient for this expenditure will be	e/were appropriated by Ordinance #	
	Funds suffic	ient for this appropriation are a	available from the source indicated below.	
	Account 1	Number:	Account Title:	Amount Not to Exceed:
	This award i	s made on a need basis and do	es not obligate Jackson County to pay any specific a	mount. The availability of
			ity, be determined as each using agency places its or	

This legislative action does not impact the County financially and does not require Finance/Budget approval.

Fiscal Note:

Funds sufficient for this transfer are available from the sources indicated below.

PC	C#		
Date: February 21, 2018		RES#	19756
Department / Division	Character/Description	From	То
General Fund - 001			
8006 - Reserve	56835 - Reserve - Operating	\$ 2,000	\$ -
5101 - Non-Departmental	56080 - Other Professional Srvs		2,000
	-	2 : i 1	
		* *	
1.	,		
	A		. ———
8			
		* =	· ·
	2	* (=	
\(\text{\constraint}\)		-	-
		¥ ;	
	·	\$ 2,000	\$ 2,000

County Auditor / Budget Officer

ARBITRAGE REBATE CONSULTING SERVICES ENGAGEMENT AGREEMENT

This Arbitrage Rebate Consulting Services Engagement Agreement ("Agreement") is made and effective as of the 6th day of February, 2018, by and between Jackson County, MO located at 415 E. 12th Street, Kansas City, MO 64106 ("Client"), and George K. Baum & Company, located at 4801 Main Street, Suite 500, Kanas City, Missouri ("GKB").

- 1. Client's Obligations. Client's obligations shall include the following:
 - A. Cooperate with GKB and timely provide GKB with access to all pertinent information and documentation needed and requested for the arbitrage rebate consulting services described in Section 3 below ("Consulting Services").
 - B. Pay GKB a consulting fee of \$2,000 for the Consulting Services, payable to GKB promptly following GKB's submission of a written invoice to Client.
- 2. Term. The Term of this Agreement shall commence on February 6, 2018, and shall expire on December 1, 2029, provided, however, that the Term of this Agreement shall automatically renew for successive periods of one year each commencing on February 6, 2019, unless either party provides the other party with a written notice of non-renewal on or before February 1st of any given year. The parties further agree that, notwithstanding the foregoing provisions of this Section 2, this Agreement shall be subject to the early termination provisions set forth in Section 4 below.
- 3. **GKB's Obligations**. GKB shall provide Client with the following Consulting Services, including arbitrage rebate computations regarding the \$36,620,000 Special Obligation Refunding and Improvement Bonds, Series 2013 from March 28, 2013 through March 28, 2018:
 - A. Examination of all tax-exempt debt to determine issues subject to rebate and yield restriction.
 - B. Review of documents to determine any exceptions to rebate.
 - C. Verification of yield on the bonds.
 - D. Analysis of all transactions relating to the investment and expenditure of obligation proceeds.
 - E. Preparation of IRS forms and filing instructions.
 - F. It is expressly understood and agreed that the Consulting Services provided by GKB are based on information and documents provided by Client. The Consulting Services can only be relied upon to the extent the information and documents provided by Client are accurate and contain no errors or omitted information.
 - G. It is expressly understood and agreed that this Agreement does not intend and is not under any circumstances to be construed as requiring GKB to perform or provide any services which may constitute the practice of law. GKB is employed in an expert financial capacity only.
 - H. It is expressly understood and agreed that, under this Agreement, GKB is acting as a consultant to Client for the Consulting Services only and is not providing Client with any advice or recommendation on or regarding

Consulting Services Engagement Agreement

the issuance of municipal securities or any municipal financial products. It is further expressly understood and agreed that the Consulting Services under this Agreement do not include any contact, discussion or negotiation with, or applications to, any other issuer of municipal securities for the benefit of Client. Accordingly, it is expressly understood and agreed that, under this Agreement, GKB is not acting as a municipal advisor or financial advisor to Client.

- 4. Termination. Notwithstanding the provisions set forth in Section 3 above, either party shall have the right to terminate this Agreement in full for any reason by providing written notice to the other party at least thirty (30) days prior to the stated termination date. In addition, Client shall provide written notice to GKB of any violation or default of the terms of this Agreement and GKB shall have thirty (30) days from the receipt of that written notice to cure such default. If GKB is not able to cure the default to Client's reasonable satisfaction by the end of such cure period, Client thereafter shall have the right to immediately terminate this Agreement. At the termination of this Agreement, in any such manner, Client shall pay GKB such compensation earned to the date of such termination, including but not limited to payment for all mutually agreed reasonable out of pocket expenses incurred by GKB prior to the date of termination, which payment shall be in full satisfaction of all claims against Client under this Agreement.
- 5. Limitation of Liability. In the event of a dispute between the parties, Client agrees that the total liability of GKB shall be limited to the compensation paid by Client to GKB in accordance with Section 2 of this Agreement.
- 6. Additional Engagements. During the Term of this Agreement, if Client decides to consider or pursue other engagements or projects that Client identifies from time-to-time that are separate and apart from the Consulting Services provided under this Agreement ("Additional Projects"), Client may engage GKB to act as its consultant for any of those Additional Projects. In that event, the parties will execute separate written engagement agreements for each of any such Additional Projects. Until such a separate additional agreement is in place, the parties understand and agree that GKB will not provide any advice or recommendations to Client regarding any such Additional Projects.
- 7. **Execution**. This Agreement may be executed in multiple counterparts and together such counterparts will be deemed an original.

IN WITNESS WHEREOF, the parties here have executed this Agreement the day and year first above written.

AGREED TO AND ACCEPTED:

Jackson County, Missouri

Ву:	
Printed Name:	
Title:	

GEORGE K. BAUM & COMPANY

By:

Printed Name: Karolyn K. Cline

Title: Vice President

Kwolyn Clin

IN THE COUNTY LEGISLATURE OF JACKSON COUNTY, MISSOURI

A RESOLUTION transferring \$8,092.00 within the 2018 Anti-Drug Sales Tax Fund to cover the costs of vacation and sick leave payouts for associates within the Corrections Population Control and Prosecuting Attorney's Anti-Violence units.

RESOLUTION NO. 19757, March 5, 2018

INTRODUCED BY Dan Tarwater III, County Legislator

WHEREAS, a transfer is needed to cover the costs of the County's payout obligation for accrued vacation and sick leave for the Corrections Population Control and Prosecuting Attorney's Anti-Violence Units; and,

WHEREAS, the County Executive recommends this transfer; now therefore,

BE IT RESOLVED by the County Legislature of Jackson County, Missouri, that the following transfer be made within the 2018 Anti-Drug Sales Tax Fund:

DEPARTMENT/DIVISION	CHARACTER DESCRIPTION	<u>FROM</u>	<u>TO</u>
Anti-Drug Sales Tax Fund			
Detention Population Control 008-2304	55010 – Regular Salaries	\$1,803	
Prosecutors Anti-Violence 008-4102	55010 – Regular Salaries	\$6,289	
Detention Population Control 008-2304 008-2304	55130 – Vacation Payout 55140- Sick Leave Payout		\$559 \$1,244
Prosecutors Anti-Violence 008-4102 008-4102	55130-Vacation Payout 55140-Sick Leave Payout		\$5,474 \$815

Effective Date: This Resolution shall be effective immediately upon its passage by a majority of the Legislature.

APPROVED AS TO FORM	N.C	10/
Chief Deputy County Cour	dn_	County Counselor
Criter Deputy County Cour	ISCIOI	County Counsaion
Certificate of Passage		
	on	ution, Resolution No. 19757 of March 5 , 2018 by the Jackson County s:
Yeas	1	Nays
Abstaining		Absent
*		
Date	_	Mary Jo Spino, Clerk of Legislature
Funds sufficient for this tra	ınsfer are available f	rom the source indicated below.
ACCOUNT NUMBER: ACCOUNT TITLE:	008 2304 55010 Anti-Drug Sales Ta: Detention Population	x Fund
NOT TO EXCEED:	Regular Salaries \$1,803.00	
ACCOUNT NUMBER: ACCOUNT TITLE:	008 4102 55010 Anti-Drug Sales Tar Prosecutors Anti-Vi	x Fund
NOT TO EXCEED:	Regular Salaries \$6,289.00	
2/28/18		1.218.01
Date	5	Chief Administrative Officer

REQUEST FOR LEGISLATIVE ACTION

Completed by County Counselor's Office: Res/Ord No.: 19757

Sponsor(s):

Dan Tarwater III

Date:

March 5, 2018

SUBJECT	Action Requested Resolution Ordinance		
	Project/Title: A Resolution authorizing the transfer of \$\frac{1}{2} \cost of employee payouts for vacation and sick leave in the departments.		
BUDGET			
INFORMATION	Amount authorized by this legislation this fiscal year:	\$8,092.00	
To be completed	Amount previously authorized this fiscal year:	\$0	
By Requesting	Total amount authorized after this legislative action:	\$8,092.00	
Department and Finance	Amount budgeted for this item * (including transfers):	\$0	
455	Source of funding (name of fund) and account code number;	141 × 176	
	FROM:	FROM ACCT	
	Anti-drug-Pop Control-Salaries, 008-2304-55010 Anti-drug-Pros.Anti-vlnc-Salaries, 008-4102-55010	\$1,803.00 \$6,289.00	
	TO:	TO ACCT	
	Anti-drug-Pop Control-Vac. Payout, 008-2304-55130	\$ 559.00	
THE PARTY TO A	Anti-drug-Pop Control-Sick Payout, 008-2304-55140	\$1,244.00	
	Anti-drug-Pros. Anti-vlnc-Sick Payout, 008-4102-55130	\$5,474.00	
	Anti-drug-Pros.Anti-vlnc-Vac. Payout, 008-4102-55140	\$ 815.00	
Yaka ya Marina a Marina			
1919 11 - 1	* If account includes additional funds for other expenses, total budgete	d in the account is: \$	
	OTHER FINANCIAL INFORMATION:		
	☐ No budget impact (no fiscal note required) ☐ Term and Supply Contract (funds approved in the an Department: Estimated Use: \$	nual budget); estimated va	lue and use of contract:
	Prior Year Budget (if applicable): Prior Year Actual Amount Spent (if applicable):		
PRIOR LEGISLATION	Prior ordinances and (date):		
	Prior resolutions and (date):		
CONTACT NFORMATION	RLA drafted by (name, title, & phone): Mary Rasmusse:	n, Budgeting Supervisor, 8	81-1278
	A Resolution authorizing the transfer of \$8,092 within the employee payouts for vacation and sick leave in the Popule departments.		
100			

-					
		Telegraphy (1977)			
	RANCE	Business License Ve	pleted (Purchasing & Derified (Purchasing & Dece - Affirmative Action)		Auditor's Office)
ATTAC	CHMENTS				
REVIE	W	Department Director:			Date:
		Finance (Budget Approv If applicable	(al):		Date: 2/21/8
		Division Manager:	Dean Peter	Baker	Date: 2/21/18
		County Counselor's Off	ice:		Date:
Fiscal		on (to be verified by B		unce Department)	
	Funds for the	nis were encumbered from	the	Fund in	
	is chargeab		nce otherwise unencumb		he expenditure credit of the fund from which
	Funds suffic	cient for this expenditure	will be/were appropriate	d by Ordinance #	
	Funds suffic	cient for this appropriation	are available from the	source indicated below.	
	Account N	lumber:	Account Title:	Amount N	ot to Exceed:
		Company of the			
				cson County to pay any sp as each using agency place	ecific amount. The availability of es its order.
	This legislat	tive action does not impac	t the County financially	and does not require Fina	nce/Budget approval.

Fiscal Note:

Funds sufficient for this transfer are available from the sources indicated below.

		PC#	<u> </u>				
Date:	February 21, 2018			RES	#	197	757
	Department / Division		Character/Description	Fror	<u>n</u>	То	
Anti-Dr	rug Sales Tax Fund - 008						
2304 - [Detention-Population Control	- 06	55010 - Regular Salaries		1,803	\$	¥
4102 - F	Prosecutors Anti-Violence	-	55010 - Regular Salaries	\$	6,289	\$	-
2304 - [Detention-Population Control	-32	55130 - Vacation Payout				559_
2304 - [Detention-Population Control	-0	55140 - Sick Leave Payout	- 0			1,244
4102 - F	Prosecutors Anti-Violence	- 9	55130 - Vacation Payout	<u> </u>			5,474
4102 - F	Prosecutors Anti-Violence	-2	55140 - Sick Leave Payout			-	815
							
-							
		.		_ s			
		-0		-0			
				102			
		27					
					-	-	
		- 2					
		.	7				
	//			\$	8,092	\$	8,092

IN THE COUNTY LEGISLATURE OF JACKSON COUNTY, MISSOURI

A RESOLUTION transferring \$23,829.00 within the 2018 Health Fund to cover the cost of the Intergovernmental Cooperative Agreement with the Mid-America Regional Council (MARC) Solid Waste Management District to provide access to the Regional Household Hazardous Waste Centers for the residents of the unincorporated county, at a cost to the County not to exceed \$23,828.70

RESOLUTION NO. 19758, March 5, 2018

INTRODUCED BY Crystal Williams, County Legislator

WHEREAS, Cass, Clay, Jackson, Platte, and Ray Counties and the City of Kansas City have formed the MARC Solid Waste Management District (SWMD) pursuant to Missouri statute; and,

WHEREAS, the City of Kansas City, Missouri, and the City of Lee's Summit, Missouri, each operate a permanent household hazardous waste (HHW) facility and have agreed to make these HHW collection facilities available for the citizens of the participating members of the SWMD; and,

WHEREAS, Jackson County has participated in the regional HHW collection program since its inception in 1997; and,

WHEREAS, the regional HHW program allows the residents of unincorporated Jackson County to utilize the Kansas City and Lee's Summit permanent facilities when disposing of household hazardous wastes; and,

WHEREAS, by Ordinance 5062, dated December 6, 2017, the Legislature did establish certain Reserve Accounts for certain budget lines within the 2018 County budget; and,

WHEREAS, certain funds appropriated in such a Reserve Account within the 2018 Health Fund are needed to cover the cost of the intergovernmental cooperative agreement with the MARC SWMD; and,

WHEREAS, there are numerous disputes between the County Executive and the Legislature regarding the validity of Ordinance 5062, relating to its construction and interpretation, and multiple related issues; and,

WHEREAS, the Chief Administrative Officer has recommended the adoption of this Resolution, without waiving any previous position taken in reliance upon the memorandum of the County Counselor dated December 22, 2017, regarding Ordinance 5062, and without waiving any position taken in reliance upon other legal memorandums provided by the Office of the County Counselor; and,

WHEREAS, the Legislature recognizes that funds identified as Reserve Funds in the adopted 2018 budget within the Health Fund are required to be designated for use for the MARC SWMD Household Hazardous Waste program; and,

WHEREAS, the Chief Administrative Officer has requested that the funds identified in this Resolution be made available for such use by the Environmental Health Division of the

Public Works Department within the 2018 budget; and,

WHEREAS the Legislature agrees that funds described in this Resolution should be made available for such use by posting to certain budget line items in the Health Fund non-departmental budget or otherwise for calendar year 2018 by the Environmental Health Division within the Public Works Department; now therefore,

BE IT RESOLVED by the County Legislature of Jackson County, Missouri, that the following transfer or equivalent documentation/identification, to accomplish posting of the funds in the Health Environmental budget management system so that the funds are available for immediate use and expenditure within the 2018 budget, be and hereby is authorized:

DEPARTMENT/DIVISION	CHARACTER/DESCRIPTION	FROM TO
Health Fund Reserve 002-8006	56835 – Reserve Operating	\$23,829
Health Fund Non-Departmental 002-5102	56790-Other Contractual Srvs	\$23,829

BE IT FURTHER RESOLVED that the County Executive be and hereby is authorized to execute the attached agreement with the MARC Solid Waste Management District, to participate in the Regional Household Hazardous Waste Centers, at a cost to the County not to exceed \$23,828.70; and,

BE IT FURTHER RESOLVED that the Director of Finance and Purchasing be and hereby is authorized to make all payments, including final payment on the Agreement.

Effective Date: This Resolution shall be effective immediately upon its passage by a majority of the Legislature.

APPROVED AS TO FORM: Chief Deputy County Counse	elor	County Course of
Certificate of Passage		
		ion, Resolution No. 19758 of March 5, 2018, , 2018 by the Jackson e as follows:
Yeas		Nays
Abstaining		Absent
Date		Mary Jo Spino, Clerk of Legislature
identification to accomplish	posting of the available for im	ransfer or equivalent documentation and/or funds in the County's budget management mediate use and expenditure are available in
ACCOUNT NUMBER: ACCOUNT TITLE:	002 8006 Health Fund	
NOT TO EXCEED:	Reserve - Op \$23,829.00	berating
expenditure is chargeable ar	nd there is a ca fund from whic	d to the credit of the appropriation to which the ash balance otherwise unencumbered in the ch payment is to be made each sufficient to
ACCOUNT NUMBER: ACCOUNT TITLE:	Non-Departm Other Contra	
NOT TO EXCEED:	\$23,829.00	13/00
3///8 Date	-	Chief Administrative Officer

REQUEST FOR LEGISLATIVE ACTION

Completed by County Counselor's Office:
Res/Qued No.: 19758
Sponsor(s): Crystal Williams
Date: March 5, 2018

SUBJECT	Action Requested Resolution Ordinance	
	Ordinance	
	Project/Title: Request to transfer funds from the Reserve Operating authorize the County Executive to execute an agreement with MARG to the Regional Household Hazardous Waste Program.	
	to the Regional Household Hazardous waste Program.	
BUDGET		
INFORMATION	Amount authorized by this legislation this fiscal year:	\$23,828.70
To be completed	Amount previously authorized this fiscal year:	\$0
By Requesting Department and	Total amount authorized after this legislative action:	\$23,828.70 \$23,828.70
Finance	Amount budgeted for this item * (including transfers): Source of funding (name of fund) and account code number;	\$25,828.70
	FROM / TO	FROM ACCT
	Health Fund Reserve - Operating	002-8006-6835 \$23,828.70
		TO ACCT
	Health Fund Non-Departmental – Other Contractual Services	002-5102-6790 \$23,828.70
	* If account includes additional funds for other expenses, total budgeted in the account	nt is: \$
	OTHER FINANCIAL INFORMATION:	
	 No budget impact (no fiscal note required) □ Term and Supply Contract (funds approved in the annual budge Department: Estimated Use: \$ 	t); estimated value and use of contract:
	Prior Year Budget (if applicable): \$23,551.84 Prior Year Actual Amount Spent (if applicable): \$23,551.84	
PRIOR LEGISLATION	Prior ordinances and (date): #5062, 12-6-17;	
	Prior resolutions and (date): #19394 3-6-17 #19069 - 2-22-16 #187	756 4-13-15 #18409 3-3-14 #18085 2-13-13
CONTACT INFORMATION	RLA drafted by (name, title, & phone): Deb Sees, Environmental H	Health Administrator 847-7070
REQUEST SUMMARY	The Environmental Health Division of the Public Works has participrevious 15 years. The Regional HHW Program allows the residents the Kansas City and Lee's Summit permanent facilities when dispose the dozen or so mobile events held throughout the metro area. The dispose of various household waste materials. The staff of MARC, Management Districts participating communities provide for the size	s of unincorporated Jackson County to utilize sing of household hazardous waste as well as county will work to successfully and safely along with the MARC Solid Waste
	This request is to transfer funds from the Health Fund Reserve - Open	erating account to Health Fund Non-

			nagement District to partic		to execute an agreement with the hold Hazardous Waste Center and
CLEA	ARANCE	Business License Ve	pleted (Purchasing & Depa rified (Purchasing & Depa ce - Affirmative Action/Pr		itor's Office)
ATTA	CHMENTS	Participation Agreement			
REVI	EW	Department Director:	BQ07.	•	Date: 2.15.2018
		Finance (Budget Approv If applicable	al):		Date: 2.15.2018 Date: 2/12/18
		Division Manager:	H		Date:
		County Counselor's Offi	ce:		Date:
Fisca	l Informatio	on (to be verified by B	udget Office in Finan	ce Department)	
\boxtimes	This expen	diture was included in the	annual budget.		
	Funds for t	his were encumbered from	the	Fund in	
以	is chargeab		nce otherwise unencumber	appropriation to which the exect in the treasury to the cred ion herein authorized.	
	Funds suffi	cient for this expenditure	will be/were appropriated	by Ordinance #	
	Funds suffi	cient for this appropriation	are available from the so	urce indicated below.	
	Account 1	Number:	Account Title:	Amount Not to	Exceed:
				on County to pay any specification each using agency places its	c amount. The availability of s order.
	This legisla	ative action does not impac	et the County financially a	nd does not require Finance/l	Budget approval.

Fiscal Note:

Funds sufficient for this transfer are available from the sources indicated below.

		J				
Date:	February 22, 2018		RES	S #	1	9758
Depart	tment / Division	Character/Description	Fro	<u>m</u>	То	
Health Fund -	002					
8006 - Reserve	e	56835 - Reserve - Operating	_ \$	23,829	\$	16
5102 - Non-De	epartmental	56790 - Other Contractual Srvs		vi		23,829
×			-		-	
					i e	
,	-					
		- 24	* (
7		-	- F		-	
		•	_			
<u> </u>			-		-	
		-	-		-	
					-	
			\$	23,829	_\$	23,829

County Auditor / Budget Officer

Intergovernmental Agreement between the MARC Solid Waste Management District and Unincorporated Jackson County, Missouri relating to the Regional Household Hazardous Waste Collection Program

This Agreement is entered into pursuant to Missouri Revised Statutes Section 70.210 et seq.

Whereas, Cass, Clay, Jackson, Platte, and Ray Counties and the City of Kansas City have formed the MARC Solid Waste Management District (SWMD) pursuant to Sections 260.300 through 260.345 of the Revised Statues of Missouri (1986 & Cum. Supp. 1990) and the members of the SWMD include most cities within the member counties; and

Whereas the City of Kansas City, Missouri (Kansas City) operates a permanent Household Hazardous Waste facility located at 4707 Deramus, Kansas City, Missouri, and operates outreach sites for collection of Household Hazardous Waste (HHW) at various locations and on various dates; and

Whereas, the City of Lee's Summit, Missouri operates a permanent Household Hazardous Waste Facility located at 2101 SE Hamblen Road, Lee's Summit; and

Whereas, Kansas City and Lee's Summit have made these HHW collection facilities available for use by members of the SWMD and the SWMD, Kansas City and Lee's Summit have agreed to create a regional household hazardous waste program for the benefit of all members of the SWMD; and

Whereas Unincorporated Jackson County, Missouri (sometimes referred to in this Agreement as the "Participating Member") intends to participate in the Regional HHW Collection Program;

Therefore, the SWMD and the Participating Member agree that participation in the Regional HHW Collection Program shall be on the following terms and conditions:

I Definitions

Household Hazardous Waste (HHW) shall mean waste that would be classified as hazardous waste by 40 CFR 261.20 through 261.35 but that is exempt under 40 CFR 261.4 (b) (1) (made applicable in Missouri by 10 CSR 25-4.261) because it is generated by households. Examples include paint products, household cleaners, automotive fluids, pesticides, batteries, and similar materials. A determination of whether any material meets this definition shall be made by Kansas City.

II Effective Date

Unincorporated Jackson County, Missouri agrees to participate in the Regional HHW Collection Program for a one-year period beginning on January 1, 2018.

III Termination

- A. Budget Limitations. This Agreement and all obligations of the Participating Member and the SWMD arising therefrom shall be subject to any limitation imposed by budget law. The parties represent that they have within their respective budgets sufficient funds to discharge the obligations and duties assumed and sufficient funds for the purpose of maintaining this Agreement. This Agreement shall be deemed to terminate by operation of law on the date of expiration of funding.
- B. Termination of regional program. If the regional household hazardous waste program is terminated prior to the expiration of this Agreement, the SWMD shall refund the amount paid by the participating member, less the cost of services provided prior to termination of the regional program. The cost of services shall be assessed at seventy-five dollars (\$75.00) for each vehicle belonging to a resident of the participating member that has been served prior to the termination of the program, not to exceed the amount paid by the participating member.

C. Each participating member will be required to notify the SWMD, Kansas City and Lee's Summit.in-writing of its intention to renew the annual agreement for the following year no later than December 15. In the event that notification is not provided in advance or the final decision is made to not rejoin the program for the upcoming year, the participating member is responsible for any costs incurred by Kansas City and/or Lee's Summit to serve residents after December 31. Kansas City and SWMD reserve the right to invoice the member city or county for any waste disposal costs incurred as a result of late notification.

IV Duties of Participating Member

- A. Fees. Unincorporated Jackson County, Missouri agrees to pay the sum of \$23,828.70 to participate in the 2018 Regional HHW Collection Program for the period from January 1 to December 31. The program participation fee is based on a per capita rate of \$1.05 applied to 2016 U.S. Census Population Estimate figures as shown in Attachment One. The fee may be adjusted if a participating member has more current census data. At least one-half of this amount shall be paid within thirty (30) days upon receiving the district invoice Payment of any remaining balance shall be paid within the following six months.
- B. Payment. The Participating Member shall be obligated for payment of the amount shown in Paragraph IV(A) irrespective of the participation of its citizens, or of any actual expenses incurred by the SWMD, Kansas City, or Lee's Summit attributable to the Participating Member, except in the event of termination of the regional program, as reflected in III(B) above. Payment by the Participating Member of the agreed upon amount shall not be contingent upon renewal of this Agreement or renewal of the Agreement between the SWMD and Kansas City or Lee's Summit.
 - Annual Renewal. The agreement between the SWMD and the Participating Member will be subject to renewal each year. To assure community information is included in the printed promotional material, agreements will be due no later than February 1, 2018. No pro ration of fees is applicable under this agreement.
- C. Contact Person. The Participating Member agrees to notify the SWMD and Kansas City, on or before the date of this Agreement, of the name of an individual who will serve as its contact person with respect to the Regional HHW Collection Program.
- V Services Provided by the SWMD
- A. Permanent Collection Facilities. HHW collection services shall be provided by Kansas City and Lee's Summit pursuant to agreements entered into between the SWMD and Kansas City, and the SWMD and Lee's Summit. Pursuant to those agreements, residents of the Participating Member may deliver HHW, by appointment, if required, and during normal hours of operation, to the Kansas City permanent HHW facility and to the Lee's Summit permanent HHW facility.
- B. Outreach Collections. Pursuant to the agreement between the SWMD and Kansas City, Kansas City has also agreed to provide contractor services for the collection of HHW at outreach collection sites throughout the SWMD area. Residents of the Participating Member will be able to deliver HHW to outreach collection sites, the dates and locations of which will be negotiated by the SWMD and Kansas City. If, at the request of a Participating Member, an outreach collection is held within its boundaries, the Participating Member agrees that Kansas City or the contractor shall have overall control of the collection activities but the Participating Member shall provide the following:
 - adequate and safe sites with unobstructed public access;
 - access to restroom facilities and drinking water
 - adequate publicity of the date and location of the mobile collection;
 - a means for the collection, removal and disposal of any wastes that do not meet the definition of hazardous waste;

- volunteers or workers to conduct traffic control, survey participating residents, stack latex paint
 and automotive batteries, and assist with non-hazardous waste removal and bulking of motor
 oil;
- means of limiting the vehicles to a number negotiated by Kansas City and the SWMD (estimated to be either 200, 300, or 400 vehicles per outreach collection);
- a forklift and forklift operator available at the opening and closing of the event; and
- access to residents of any city or county that is also a participating member.

VI Reports

The SWMD will provide to the Participating Member quarterly reports on the operations of the Kansas City and Lee's Summit permanent facilities and on the operations of the outreach collections, based on information provided to the SWMD by Kansas City and Lee's Summit. The quarterly reports shall include the following information:

- Total number vehicles using each facility (permanent or mobile) on a quarterly basis;
- Number of vehicles from each participating member using the facility;
- An end-of-the-year summary report including waste composition and disposition.
- Each program year the district will provide brochures which include facility hours of operation, mobile event schedule, and contact information

VII Insurance

A. *Insurance*. The SWMD agrees that, pursuant to the terms of its Agreement with Kansas City, Kansas City shall maintain liability insurance related to the outreach collection sites under which the community where the site is located shall be named as an additional insured.

VIII Legal Jurisdiction

Nothing in this Agreement shall be construed as either limiting or extending the legal jurisdiction of the parties.

MARC Solid Waste Management Di	strict:	Participating Member:	»
from Bun	Date:///	(Date :
Chris Bussen, Chair	/ /	:	
		Print Name	
		Print Title	· · · · · · · · · · · · · · · · · · ·

Attachment 1	2018 Regional Household Hazardous Waste Collection Program Attachment 1 2016 \$1.		
Community	Population Estimates	per capita	
Archie	1,210	\$ 1,270.50	
Belton	23,290	\$ 24,454.50	
Blue Springs	54,431	\$ 57,152.55	
Buckner	3,055	\$ 3,207.75	
Camden Point	536	\$ 562.80	
Claycomo Village	1,471	\$ 1,544.55	
Cleveland	670	\$ 703.50	
Dearborn	508	\$ 533.40	
Drexel	959	\$ 1,006.95	
Edgerton	587	\$ 616.35	
Excelsior Springs	11,522	\$ 12,098.10	
Garden City	1,630	\$ 1,711.50	
Gladstone	27,114	\$ 28,469.70	
Glenaire	581	\$ 610.05	
Grain Valley	13,684	\$ 14,368.20	
Grandview	25,190	\$ 26,449.50	
Greenwood	5,658	\$ 5,940.90	
Hardin	539	\$ 565.95	
Harrisonville	10,042	\$ 10,544.10	
Kearney	9,790	\$ 10,279.50	
Lake Lotawana	2,047	\$ 2,149.35	
Lake Tapawingo	724	\$ 760.20	
Lake Waukomis	910	\$ 955.50	
Lake Winnebago	1,160	\$ 1,218.00	
Lawson	2,406	\$ 2,526.30	
Liberty	30,614	\$ 2,326.30	
Loch Lloyd	725	\$ 761.25	
Lone Jack	1,160	\$ 1,218.00	
North Kansas City	4,376	\$ 4,594.80	
Oak Grove	7,994		
Orrick	7,994	\$ 8,393.70 \$ 847.35	
Parkville	6,514	<u> </u>	
Peculiar	4,979	·	
Platte City			
Pleasant Hill	4,872	\$ 5,115.60	
	8,444	\$ 8,866.20	
Pleasant Valley	3,067	\$ 3,220.35	
Raymore	20,839	\$ 21,880.95	
Raytown	29,261	\$ 30,724.05	
Richmond	5,575	\$ 5,853.75	
Riverside	3,227	\$ 3,388.35	
Smithville	9,455	\$ 9,927.75	
Sugar Creek	3,304	\$ 3,469.20	
Weatherby Lake	1,923	\$ 2,019.15	
Weston	1,753	\$ 1,840.65	
Wood Heights	697	\$ 731.85	
Unincorporated Cass County	24,997	\$ 26,246.85	
Unincorporated Clay County	15,776	\$ 16,564.80	
Unincorporated Jackson Co.	22,694	\$ 23,828.70	
Unincorporated Platte County Unincorporated Ray County	27,759	\$ 29,146.95	
	11,341	\$ 11,908.05	